

# Strategic Environmental Assessment of the Longford Town Local Area Plan Scoping Report

## **Longford County Council**

Final report Prepared by LUC May 2023

Version	Status	Prepared	Checked	Approved	Date
1	Draft Report for client review	M Andrew M Mc Ginley	M Mc Ginley	N James	08.03.2023
2	Draft Final Report for consultation	M Andrew M Mc Ginley	N James	N James	17.03.2023
3	Final Report	R Myerscough	M Mc Ginley	N James	09.05.2023



#### Land Use Consultants Limited

Registered in England. Registered number 2549296. Registered office: 250 Waterloo Road, London SE1 8RD. Printed on 100% recycled paper

Strategic Environmental Assessment of the Longford Town Local Area Plan

# Contents

# Chapter 1

Introduction

9
14
20
22
22
23
25

8

27

32

47

#### Chapter 2 Scoping the SEA

Geographical and transboundary scope of the SEA	27
Temporal scope of the SEA	27
Environmental scope of the SEA	28

#### Chapter 3 Relationships with other relevant plans

Key international plans and environmental protection objectives	33
Key national plans and environmental protection objectives	35
Key regional / local plans and environmental protection objectives	39
Implications of the policy review for the Longford Town LAP	42

#### **Chapter 4**

Natural capital and ecosystem services

#### **Chapter 5**

Biodiversity, flora and fauna

Baseline information	49
Key environmental issues and likely evolution without the Longford Town LA	
	56
Corresponding Environmental Protection Objectives in the EPO Framework	57

#### **Chapter 6**

#### Population and human health

Baseline information	58
Key environmental issues and likely evolution without the Longford Town LAR	
	78
Corresponding Environmental Protection Objectives in the EPO Framework	80

Chapter 7	<mark>8</mark> 1
Climatic factors	
Chapter 8	93

Air

#### **Chapter 9** Soil

Baseline information 98 Key environmental issues and likely evolution without the Longford Town LAP 104

#### **49**

58

1

3

98

## **Chapter 10** Water **Baseline information** Key environmental issues and likely evolution without the Longford Town LAP 109

#### Chapter 11 111 Cultural heritage including architectural and archaeological heritage

**Baseline** information 111 Key environmental issues and likely evolution without the Longford Town LAP 116

#### Chapter 12

Landscape

Baseline information	118
Key environmental issues and likely evolution without the Longfor	d Town LAP
	123

#### **Chapter 13** Material assets

Baseline information Key environmental issues and likely evolution without the Longford Town LAP 135

#### **Chapter 14**

#### 106

106

118

#### 126

126

137

#### Contents

# Proposed framework for assessing significant environmental effects

EPO framework Use of the EPO framework Assessment of impacts and mitigation Consideration of reasonable alternatives Monitoring	139 144 145 148 149
Chapter 15 Conclusion and next steps	150
Statutory consultation process Next steps	150 151
Appendix A Review of relevant plans	152
Appendix B Consultation submissions/observations	186
Environmental Protection Agency Geological Survey Ireland	186 189
References	191

#### **Table of Tables**

Table 6.1: Population change in County Longford	59
Table 6.2: Social housing targets for 2022-2026	63
Table 6.3: Housing targets for people with disabilities	63
Table 6.4: Travel times between key services and facilities	73
Table 14.1: SEA topic and corresponding EPOs	138
Table 14.2: SEA scoring of effects	145
Table 14.3: Interaction between topics	147

#### **Table of Figures**

Figure 1.1: Location	13
Figure 1.2: SEA, AA and SFRA stages corresponding with the Longford Tow	/n
Local Area Plan stages	21
Figure 3.1: Hierarchy of plans	33
Figure 5.1: Biodiversity sites	53
Figure 5.2: Ancient and long established woodland sites	54
Figure 6.1: Population of Longford Town Local Area Plan Electoral Divisions	61
Figure 6.2: Percentage of persons with 'very good' and 'good' health	67
Figure 6.3: Health of residents in Longford Town (2016 Census)	68
Figure 6.4: Affluence and deprivation in Longford	77
Figure 9.1: Bedrock geology	100
Figure 9.2: Geological sites	101
Figure 9.3: Soil types	102
Figure 9.4: Vacant and derelict sites	103
Figure 10.1: Watercourses, waterbodies and Source Protection Areas	108
Figure 11.1: Heritage assets	114
Figure 12.1: Landscape Character Types	122
Figure 13.1: Transport network	132

# Chapter 1 Introduction

**1.1** Longford County Council (hereafter referred to as 'LCC' or 'the Council') commissioned LUC to undertake the Strategic Environmental Assessment of the Longford Town Local Area Plan (LAP) 2023-2029.

**1.2** The Strategic Environmental Assessment (SEA) process is a requirement of the SEA Directive 2001/42/EC **[See reference 1]** which requires than an environmental assessment is carried out of certain plans and programmes (P/P), including Local Area Plans, which are likely to have significant effects on the environment. The purpose of SEA, as defined in Article 1 of the SEA Directive is 'to provide for a high level of protection of the environment and to contribute to the integration of environmental considerations into the preparation and adoption of plans...with a view to promoting sustainable development'.

**1.3** In Ireland, the SEA Directive has been transposed into national legislation through:

- S.I. No. 435 of 2004 (European Communities (Environmental Assessment of Certain Plans and Programmes) Regulations 2004 [See reference 2], as amended by S.I. No. 200 of 2011 (European Communities (Environmental Assessment of Certain Plans and Programmes) (Amendment) Regulations 2011) [See reference 3].
- S.I. No. 436 of 2004 (Planning and Development (Strategic Environmental Assessment) Regulations 2004 [See reference 4], as amended by S.I. No. 201 of 2011 (Planning and Development (Strategic Environmental Assessment) (Amendment) Regulations 2011) (i.e. the 'SEA Regulations') [See reference 5].

Under the SEA Regulations, there is a requirement for SEA of all Local Area Plans for areas that have a population or target population of 5,000 persons or more. Longford Town has a population exceeding this threshold; therefore, SEA is required as part of the plan-making process.

**1.4** The objective of this SEA is to ensure that the environmental effects of the Longford Town LAP are identified during its development, providing the opportunity for negative environmental effects to be avoided, mitigated or compensated and for positive environmental effects to be enhanced, where opportunities arise. In this way, environmental considerations can be integrated into the preparation of the Longford Town LAP.

**1.5** The purpose of this Scoping Report is to provide context for, and determine the scope of, the SEA of the and to set out the assessment framework for undertaking the later stages of the SEA.

## Description of the Longford Town Local Area Plan

#### Context for the Longford Town Local Area Plan

**1.6** County Longford is located in the Midlands of Ireland within the administrative boundary of the Eastern and Midland Regional Assembly. It is bordered by County Westmeath (south and east), Leitrim (north-west), Roscommon (west), and Cavan (north-east). Longford Town is in the centre of the county and is the principal town of the county, with established employment areas and substantial administrative and retail functions. The plan area is shown in **Figure 1.1**.

**1.7** Given its Midlands location, County Longford is strategically positioned as a portal to the Northern and Western Region, with the county well served by transport links in the form of the Dublin to Sligo rail line, and several strategic roads which traverse the county, including the N4 and N5, both of which are components of the Trans-European Transport Networks (TEN-T) Comprehensive Network. This high degree of accessibility has helped retain and enhance a range of enterprises within the County, as well as attract new businesses and industries to the locality.

**1.8** Longford Town has a compact and walkable centre with a distinct layout, built heritage and strong identity. The industrial, administrative, transportation and military history of the town is reflected in this identity through the Camlin River, Royal Canal, Connolly Barracks and St. Mel's College and Cathedral.

# Background to the Longford Town Local Area Plan

**1.9** The current Longford County Development Plan (CDP) **[See reference 6]** came into effect on 30<sup>th</sup> November 2021. The CDP sets out the statutory framework for land-use planning and sustainable development for the six-year period between 2021 and 2027. County Policy Objective (CPO) 4.9 of the CDP states that the Council will prepare and implement a Local Area Plan (LAP) for Longford Town within two years from the adoption of the Longford CDP 2021-2027. The LAP will be informed by a Local Transport Plan (LTP) to be prepared for Longford Town.

**1.10** Other CPOs specific to Longford Town are as follows:

- Support the role and function of Longford Town as the principal economic driver and focus of investment for the county (i.e. a 'Key Town' as identified by the RSES) (CPO 4.7 – 4.9).
- Support and prioritise regeneration opportunities in Longford Town including enhanced accessibility and sustainable mobility; town centre improvements; developing the town as a tourism hub; regeneration at the

River Camlin, the Camlin Quarter, the Ballyminion area; improved linkages; and wider regeneration (CPOs 6.62 - 6.80).

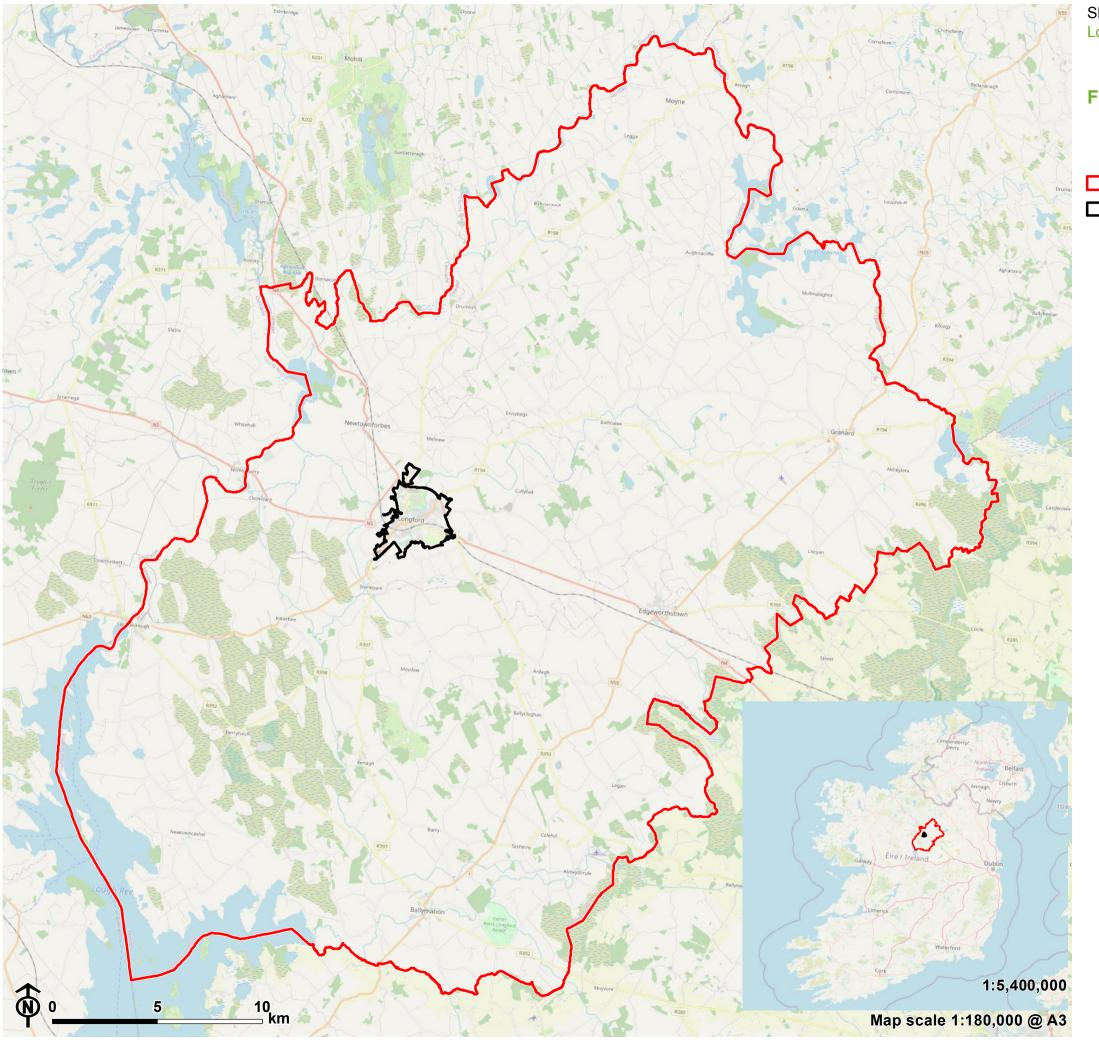
- Promote regional-scale employment in the Primary Economic Growth Centre of Longford Town and promote the town's role as a key hub for employment, enterprise, tourism and innovation (CPOs 8.26 – 8.33).
- Improve the retail and high-street environment of Longford Town (CPOs 8.76 8.79).
- Protect the character of the Architectural Conservation Area in Longford Town (CPOs 11.27 – 11.29).
- Encourage a residential density of 35-40 units/ha in Longford town centre (CPO 16.17).

# Scope and content of the Longford Town Local Area Plan

1.11 The Longford Town LAP will be a statutory document that sets out an overall strategy for the proper planning and sustainable development of Longford Town over a six-year horizon (2023-2029) and will have a strong focus on the integration of land-use and transportation. The Longford Town LAP will consist of a written statement containing a broad set of aims and objectives for the town, in addition to detailed policies and guidance for the sustainable development of social, physical and environmental infrastructure within Longford Town. The Longford Town LAP will include maps detailing specific land-use zonings within the town, which will be informed by the Longford Town Zonings that were included in the recently adopted Longford CDP 2021-2027 Volume 2 – Appendix 1 Land Use Zonings and which have been updated as necessary as part of the LAP process [See reference 7]. The emerging Longford Town LTP will inform the Longford Town LAP, as recommended in the Regional Spatial Economic Strategy for the Eastern and Midlands Region.

#### Stage of the Longford Town Local Area Plan

**1.12** Longford County Council is currently preparing the Draft Longford Town LAP. It is anticipated that the Draft Longford Town LAP will be published for public consultation by the Council in summer 2023. The submissions and observations received during the public consultation period will be reviewed and considered by the Council during the finalisation of the Longford Town LAP. Depending on the scale and nature of Material Alterations to the Draft LAP, a revised version of the LAP may be published for public consultation. It is expected that the Longford Town LAP will be adopted in 2024.



© OpenStreetMap (and) contributors, CC-BY-SA

CB:AHB EB:mcginley\_m LUC FIG1\_1\_Location\_A3L 09/03/2023 Source: Longford CC, OSM, OSi

SEA of the Longford Town Local Area Plan Longford County Council



Figure 1.1: Location

Longford County Longford Town LAP Study Area



### **Strategic Environmental Assessment**

#### Stages in the SEA process

**1.13** The SEA of the Longford Town LAP comprises the following principal stages:

- Stage 1: Scoping (current stage): Consultation with the Environmental Authorities on the scope and level of detail to be considered in the assessment; and finalisation of the Scoping Report taking into account the submissions and observations received from the Environmental Authorities.
- Stage 2: Draft Environmental Report: An assessment of the likely significant impacts on the environment as a result of the Longford Town LAP.
- **Stage 3: Consultation** on the **draft Environmental Report**.
- Stage 4: Evaluation of the submissions and observations made on the draft Environmental Report.
- Stage 5: Addendum Environmental Report: An assessment of the material alterations to the Longford Town LAP.
- **Stage 6: Consultation** on the **Addendum Environmental Report**.
- Stage 7: Evaluation of the submissions and observations made on the Addendum Environmental Report.
- Stage 8: Final Environmental Report: Preparation of a Final Environmental Report that is consistent with the finalised plan.
- Stage 9: SEA Statement: Identifying how environmental considerations and consultation have been integrated into the final Longford Town LAP.

#### Stage 1: Scoping

**1.14** The Scoping Report is required to provide information for consideration in respect of the requisite content of the SEA. It is obligatory to conduct the scoping stage of an SEA such that the content and boundaries for the SEA are agreed prior to commencement of the Environmental Report.

**1.15** The main stages in carrying out scoping include:

- Identifying plans and broader environmental objectives of relevance to the LAP.
- Scoping of SEA Topics [See reference 8] relevant to the LAP.
- Identifying geographic, temporal and transboundary scope of the LAP.
- Collecting baseline information.
- Identifying sustainability issues and problems.
- Developing the Environmental Protection Objectives (EPO) Framework comprising environmental objectives, indicators and targets to allow the evaluation of impacts on the environment.
- Consulting on the scope of the SEA.

**1.16** In accordance with Article 14C of the SEA Regulations, the competent authority preparing the Longford Town LAP, in this case Longford County Council, is required to consult with consultation bodies on the scope and level of detail of the information to be included in the Environmental Report. This Scoping Report was issued to the Environmental Authorities and adjoining local authorities for the four-week statutory consultation period from Tuesday 28<sup>th</sup> March to Thursday 27<sup>th</sup> April 2023. The consultation period was extended by two days to account for the two bank holidays which coincided with the consultation period. The Scoping Report has been subsequently updated to take account of the submissions received from the Environmental Authorities and adjoining local authorities. Two submissions were received in response to the SEA Scoping Report. These were from Geological Survey Ireland and the Environmental Protection Agency. The issues raised in these submissions and

how they have been taken into account in this Scoping Report are detailed in **Appendix B**.

#### **Stage 2: Draft Environmental Report**

**1.17** Following the Scoping Report stage, the process will move onto the next stage where the Environmental Report (ER) of the Longford Town LAP will be compiled, in line with the completed Scoping Report. The Draft ER will contain the findings of the assessment of the likely significant effects on the environment resulting from implementation of the Longford Town LAP. It will reflect the requirements of the SEA Directive and the transposed SEA Regulations.

1.18 The ER will be structured as follows:

- An outline of the Longford Town LAP and its relationship with other relevant plans.
- The environmental characteristics of the study area, including any problems and issues identified and their likely evolution without the LAP.
- Key environmental policy objectives set at the international, national and local levels that are relevant to the LAP.
- The EPO Framework and the criteria used to make judgements about the effects of the LAP.
- The likely significant effects of the LAP and reasonable alternative options appraised against each of the objectives in the EPO Framework, taking into account mitigation.
- An outline of the reasons for selecting the alternatives and a description of any difficulties encountered during the assessment process, including data limitations.
- How consultation comments have been taken into account.
- Proposed monitoring framework for significant effects identified (including uncertain effects where these could become significant).

Appendices, including the consultation responses tables, and SEA matrices.

**1.19** The ER will clearly set out the SEA conclusions for the LAP highlighting any likely significant effects, and would make any recommendations for mitigating potential negative effects identified. The assessment of significant effects will include likely secondary, cumulative, synergistic, short-medium-long term, permanent, temporary, positive and negative effects, as well as the interrelationships between each SEA topic, as set out in Schedule 2B of the SEA Regulations. The ER will be accompanied by a Non-Technical Summary document.

# Stage 3: Consultation on the Draft Environmental Report

**1.20** Public consultation will be carried out on the Draft Environmental Report for a six-week period in summer 2023. The Draft Environmental Report and associated Non-Technical Summary will be published on Longford County Council's website for consultation during this period.

#### **Stage 4: Addendum Environmental Report**

**1.21** The submissions and observations received during the public consultation period will be reviewed and responded to in the Second Chief Executive's Report. A screening assessment of the alterations to the LAP, where proposed, will be undertaken to determine their likely significant effects. If likely significant effects are identified, an Addendum Environmental Report will be prepared to accompany the Proposed Material Alterations to the LAP.

#### Stage 5: Consultation on the Addendum Environmental Report

**1.22** Public consultation will be carried out on the Addendum Environmental Report and Proposed Material Alterations to the LAP for a four-week period in late summer 2023.

#### **Stage 6: Final Environmental Report**

**1.23** Submissions from the previous round of public consultation will be responded to in the Third Chief Executive's Report. A Final Environmental Report and accompanying Non-Technical Summary will be prepared that is consistent with the finalised LAP and will be made available on the Council's website.

#### Stage 7: SEA Statement

**1.24** An SEA Statement will be prepared identifying how each of the requirements in Article 14L of the SEA Regulations have been met during the SEA process. The finalised SEA Statement will be published after the Council adopts the Longford Town LAP.

#### SEA guidance documents

**1.25** The following principal sources of guidance will be used during the overall SEA process and during preparation of the Scoping and Environmental Reports:

Strategic Environmental Assessment (SEA) Pack. 2022. Environmental Protection Agency [See reference 9].

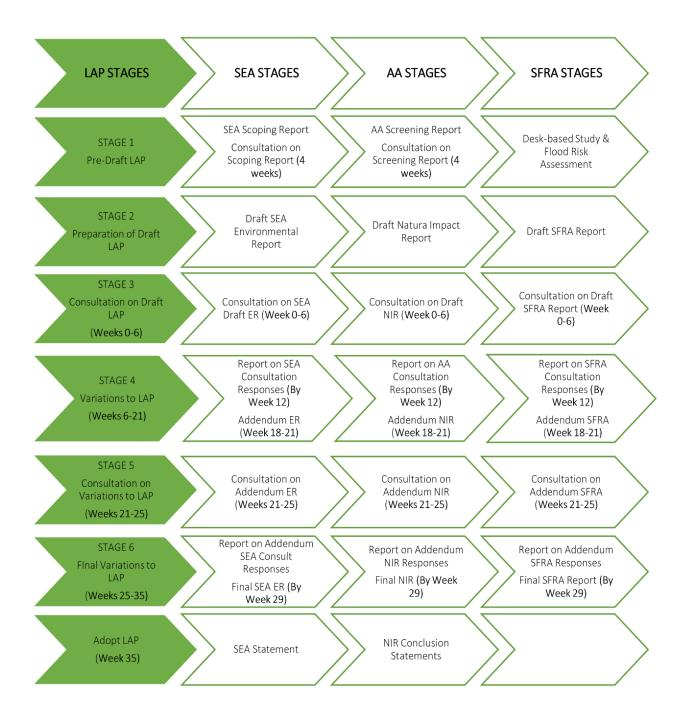
- SEA Spatial Information Sources Inventory. 2022. Environmental Protection Agency [See reference 10].
- Good Practice Guidance on SEA Screening. 2021. Environmental Protection Agency [See reference 11].
- Good Practice Guidance on Cumulative Effect Assessment in SEA. 2020.
   Environmental Protection Agency [See reference 12].
- Guidance on SEA Statements and Monitoring. 2020. Environmental Protection Agency [See reference 13].
- Second Review of SEA Effectiveness in Ireland. 2020. Environmental Protection Agency [See reference 14].
- Integrating Climate Change into Strategic Environmental Assessment in Ireland - A Guidance Note. 2019. Environmental Protection Agency [See reference 15].
- GISEA Manual Improving the Evidence Base in SEA. 2017.
   Environmental Protection Agency [See reference 16].
- Developing and Assessing Alternatives in Strategic Environmental Assessment – Good Practice Guidance. 2015. Environmental Protection Agency [See reference 17].
- Integrating Biodiversity Impact Assessment: Streamlining AA, SEA and EIA Processes – Practitioner's Manual. STRIVE Report Series No. 106. 2013. Environmental Protection Agency [See reference 18].
- SEA Process Checklist Consultation Draft. 2013. Environmental Protection Agency [See reference 19].
- Implementation of SEA Directive (2001/42/EC). Assessment of Certain Plans and Programmes on the Environment. Guidelines for Regional Planning Authorities. November 2004. Department of Environment, Heritage and Local Government [See reference 20].
- Development of Strategic Environmental Assessment (SEA)
   Methodologies for Plans and Programmes in Ireland. Synthesis Report.
   2003. Environmental Protection Agency [See reference 21].

**1.26** The SEA has also had regard to the findings of the EPA's 2012 **[See reference** 22] and 2020 **[See reference** 23] reviews of SEA effectiveness in Ireland.

# Links to other assessments of the Local Area Plan

**1.27 Figure 1.2** illustrates the iterative processes between the SEA, Appropriate Assessment (AA) and Strategic Flood Risk Assessment (SFRA) and preparation of the Longford Town LAP.

# Figure 1.2: SEA, AA and SFRA stages corresponding with the Longford Town Local Area Plan stages



### **Appropriate Assessment**

**1.28** SEA does not stand alone in environmental assessments of plans including the Longford Town LAP. There is a high level of overlap between the SEA process and the AA process, in particular relating to biodiversity, human health, water, etc (see **Figure 1.2**).

**1.29** Article 6(3) of the EU Habitats Directive **[See reference** 24**]** is transposed for certain plans in Ireland by S.I. No. 477/2011 (European Communities (Birds and Nature Habitats) Regulations, 2011 **[See reference** 25**]**, as amended by S.I. No. 293 of 2021) **[See reference** 26**]**, and Part XAB of the Planning and Development Act 2000, as amended **[See reference** 27**]**.

**1.30** All plans and projects that either individually or in combination with other plans, are likely to have a significant effect on any site in the Natura 2000 network (i.e., those designated as Special Areas of Conservation or Special Protection Areas, collectively referred to as 'European sites'), require an Appropriate Assessment (AA) of these effects to determine if they will adversely affect the integrity of these sites. If the effects are deemed to be significant, potentially significant, or uncertain then the plan or project must undergo Stage 2 AA.

**1.31** Screening for Appropriate Assessment is currently being prepared and the findings will be taken into account in the Draft Environmental Report.

### **Strategic Flood Risk Assessment**

**1.32** The requirement for Strategic Flood Risk Assessment (SFRA) of certain plans is provided under 'The Planning System and Flood Risk Management Guidelines for Planning Authorities' [See reference 28] and 'Circular PL2/2014: Flood Guidelines' [See reference 29]. A SFRA will be undertaken alongside the Draft LAP, identifying and assessing flood risk to inform the content of the LAP

including policies, objectives and land use zoning. The findings of the SFRA will be taken into account in the Draft Environmental Report.

### **Requirements of the SEA Regulations**

**1.33** The relevant sections of this report that are considered to meet the SEA Regulations requirements are signposted below. This information will also be included and updated, as necessary, in the Environmental Report to show how the requirements of the SEA Regulations have been met through the SEA process.

#### Schedule 2B

**1.1** The SEA Regulations require the responsible authority to prepare, or secure the preparation of, an 'Environmental Report'. The Environmental Report must identify, describe and evaluate the likely significant effects on the environment of implementing the plan and reasonable alternatives, taking into account the objectives and geographical scope of the plan (Article 14D). The information required by Schedule 2B of the SEA Regulations is set out below, indicating which part(s) of this report provide that information (as outlined above, this information will be updated in the Environmental Report):

- a) An outline of the contents, main objectives of the plan and relationship with other relevant plans.
  - Covered in Chapter 1, Chapter 3 and Appendix A.
- b) The relevant aspects of the current state of the environment and the likely evolution thereof without implementation of the plan.
  - Covered in Chapters 5-13.
- c) The environmental characteristics of areas likely to be significantly affected.
  - Covered in Chapters 5-13.

- d) Any existing environmental problems which are relevant to the plan including, in particular, those relating to any areas of a particular environmental importance, such as areas designated pursuant to Directives 79/409/EEC and 92/43/EEC.
  - Covered in Chapters 5-13.
- e) The environmental protection objectives, established at international, European Union or national level, which are relevant to the plan and the way those objectives and any environmental, considerations have been taken into account during its preparation.
  - Covered in Chapter 3 and Appendix A.
- f) The likely significant effects on the environment, including on issues such as biodiversity, population, human health, fauna, flora, soil, water, air, climatic factors, material assets, cultural heritage including architectural and archaeological heritage, landscape and the interrelationship between the above factors. (Footnote: These effects should include secondary, cumulative, synergistic, short, medium and long-term permanent and temporary, positive and negative effects.)
  - Requirement will be addressed in the Environmental Report.
- g) The measures envisaged to prevent, reduce and as fully possible offset any significant adverse effects on the environment of implementing the plan.
  - Requirement will be addressed in the Environmental Report.
- h) An outline of the reasons for selecting the alternatives dealt with, and a description of how the assessment was undertaken including any difficulties (such as technical deficiencies or lack of know-how) encountered in compiling the required information.
  - Requirement will be addressed in the Environmental Report.
- i) A description of measures envisaged concerning monitoring of the significant environmental effects of implementation of the plan.
  - Requirement will be addressed in the Environmental Report.

- j) A non-technical summary of the information provided under the above headings.
  - Requirement will be addressed in the Environmental Report.

#### **Structure of the Scoping Report**

**1.34** This chapter describes the background to the production of the Longford Town LAP and the requirement to undertake SEA. **Chapter 2** describes the scoping of the SEA. **Chapter 3** describes the relationship of the Longford Town LAP with other relevant plans. **Chapter 4** details the natural capital and ecosystem services that will be taken into account during the SEA of the Longford Town LAP.

**1.35** The remainder to the Scoping Report is structured around the SEA topics listed in the Schedule 2B of the SEA Regulations. Each chapter sets out the baseline information for the SEA topic and identifies the key environmental issues for Longford Town relating to that subject area, informed by the preceding policy context and baseline, and sets out their likely evolution without the Longford Town LAP. The subject area chapters are as follows:

- **Chapter 5:** Biodiversity, flora and fauna.
- **Chapter 6:** Population and human health.
- **Chapter 7:** Climatic factors.
- Chapter 8: Air.
- Chapter 9: Soil.
- Chapter 10: Water.
- Chapter 11: Cultural heritage including architectural and archaeological heritage.
- **Chapter 12:** Landscape.
- Chapter 13: Material assets.

#### Chapter 1 Introduction

**1.36** SEA Guidance recognises that data gaps will exist but suggests that where baseline information is unavailable or unsatisfactory, authorities should consider how it will affect their assessments and determine how to improve it for use in the assessment of future plans. Where there are data gaps in the baseline and forthcoming reports, these are highlighted in the text. The collection and analysis of baseline data is regarded as a continual and evolving process, given that information can change or be updated on a regular basis. Relevant baseline information will be updated during the SEA process as and when data is published.

**1.37 Chapter 14** sets out the SEA Framework against which the effects of the Longford Town LAP will be assessed and explains how this has been developed. **Chapter 15** outlines the next steps in the SEA process.

**1.38** The SEA Regulations also require the interrelationship between the various SEA topics to be addressed. It is acknowledged that many of the environmental topics and SEA objectives overlap and interact. For example, biodiversity is affected by climate change, air pollution and environmental pollution. Human health is also influenced by these topics and by biodiversity itself. In order to minimise repetition, enable assessment and highlight specific effects, the policy review, baseline and SEA Framework are separated by topic, with the information most relevant to that topic included. Significant interactions between different effects on different topic areas will be acknowledged in the Environmental Report.

**1.39** The main report is supported by **Appendix A** which details the review of plans most relevant to the Longford Town LAP. **Appendix B** details the consultation responses received on the Scoping Report.

# Chapter 2 Scoping the SEA

# Geographical and transboundary scope of the SEA

**2.1** The Longford Town LAP covers the town of Longford and its environs and sets a strategic framework for future development in the town. The Longford Town LAP will be informed by the Local Transport Plan (LTP) that is being prepared for Longford Town and environs. The focus of the LAP will be meeting the needs of Longford Town however consideration will also be given to the effects beyond the plan area boundary in the wider County Longford area.

2.2 Figure 1.1 illustrates the geographical extent of the Longford Town LAP.

#### **Temporal scope of the SEA**

**2.3** The Longford Town LAP will cover a six-year period. In line with the SEA Regulations, short, medium and long-term impacts (including secondary, cumulative, synergistic, permanent and temporary, positive and negative effects) will be considered during the assessment.

**2.4** For the purpose of this SEA, the following time frames will be considered:

- The short term will consider the period up to 2024.
- The medium term will consider the period up to 2026.
- The long term will consider the period up to 2029 and beyond.

### **Environmental scope of the SEA**

**2.5** In accordance with the SEA Regulations, consideration has been given to whether the environmental effects, both positive and negative, of the Longford Town LAP are likely to be significant. A summary of the potential issues is presented below by environmental topic and whether the SEA topic is scoped in or out for assessment in the Environmental Report.

#### Biodiversity, flora and fauna

- Potential for loss of functionally linked habitat and fragmentation of the network of biodiversity sites from new developments.
- Potential for additional pressure on biodiversity sites (which may already be under pressure from recreational access and disturbance, pollution, and climate change) from improved accessibility as a result of the Longford Town LAP.
- SEA topic **scoped in** for assessment in the Environmental Report.

#### Population and human health

- Longford has a young and growing population which will place additional demand on local services and facilities including housing, education, healthcare and childcare services. In line with national trends, the older population in Longford is projected to grow significantly, placing additional pressures on housing and social care services, as well as public transport services.
- According to the Pobal HP Deprivation Index, County Longford is the eighth most deprived region in the country and generally experiences varied levels of deprivation. Substantial spatial variation exists in levels of deprivation with the most disadvantaged and affluent areas in County Longford within Longford Town. The Longford Town LAP will have a positive effect on this SEA topic as it provides an opportunity to close the

gap through spatial planning, particularly by encouraging new development that will provide jobs, raise income levels, support education/skills/training, reduce crime, and remove barriers to housing and services.

- High levels of car dependency amongst the population of Longford and HGV traffic travelling through the town contribute towards traffic congestion and a decline in air quality, particularly during peak commuter times. There is potential for the Longford Town LAP to have a positive effect on this SEA topic by reducing air and/or noise pollution through the creation of a safe and accessible active travel network, thereby improving the health and wellbeing of the population of Longford.
- SEA topic **scoped in** for assessment in the Environmental Report.

#### **Climatic factors**

- The Longford Town LAP provides various opportunities to adapt and mitigate to climatic factors by:
  - promoting sustainable development, for example by locating development in sustainable locations that would not be significantly impacted by flooding (or likely to increase flooding elsewhere) and ensuring it is designed to be flood resilient;
  - reducing the need to travel by private car;
  - creating and enhancing green and blue infrastructure networks;
  - incorporating Sustainable urban Drainage Systems (SuDS) as part of new developments;
  - promoting low carbon design and energy efficiency of new developments; and
  - promoting the use of renewable or low carbon energy sources in new developments.
- SEA topic **scoped in** for assessment in the Environmental Report.

#### Air

- The Longford Town LAP will have a positive effect on this SEA topic as it seeks to locate development sustainably i.e. with good access to services, facilities and sustainable transport modes. This will reduce the need to travel by petrol/diesel vehicles and their associated emissions which are a significant contributor to poor air quality with resultant adverse effects on human health.
- SEA topic **scoped in** for assessment in the Environmental Report.

#### Soil

- Potential development pressures may cause an increase in demand for land and result in the loss of valuable soils.
- The regeneration of Longford Town's infill/brownfield land through regeneration of particular sites is likely to have a positive effect on this SEA topic.
- SEA topic **scoped in** for assessment in the Environmental Report.

#### Water

- The water environment has the potential to be both directly and indirectly affected by the Longford Town LAP, with development potentially contributing to the pollution of nearby watercourses and groundwater and adversely affecting drainage of surface water.
- SEA topic **scoped in** for assessment in the Environmental Report.

#### Cultural heritage including architectural heritage

New development may negatively affect heritage assets due to loss or damage or setting impacts. Archaeological and paleo-archaeological interests could also be at risk from new development.

- The Longford Town LAP could positively contribute to the rejuvenation of the historic town by enhancing accessibility and sustainable mobility within the town centre and between the core and surrounding areas, and through public realm enhancement and town centre regeneration.
- SEA topic **scoped in** for assessment in the Environmental Report.

#### Landscape

- New development may adversely affect landscape quality, including the character and visual amenity of areas beyond designations.
- Conversely, the regeneration of sites that currently detract from the overall landscape quality of the town will enhance Longford Town's landscape and townscape.
- SEA topic **scoped in** for assessment in the Environmental Report.

#### Material assets

- Potential impacts include conflict with other land uses, and the generation of construction waste from new schemes.
- SEA topic **scoped in** for assessment in the Environmental Report.

# Chapter 3 Relationships with other relevant plans

**3.1** The proposed Longford Town LAP is greatly influenced by other plans and by broader environmental objectives. The Longford Town LAP must conform to environmental protection legislation and the environmental objectives established at international, European, and national levels, as well as contributing to the goals of a wider range of other plans.

Schedule 2B of the SEA Regulations requires, among other things:

- "an outline of the contents and main objectives of the plan and relationship with other relevant plans"; and
- the environmental protection objectives, established at international, European Union or national level, which are relevant to the plan and the way those objectives and any environmental considerations have been taken into account during its preparation".

**3.2** A review of the key international, European and national legislation and plans of relevance to the Longford Town LAP is detailed in **Appendix A.** It should be noted that this Scoping Report has been prepared to be proportionate to the scale and nature of the proposed changes that may result from the implementation of the LAP. It is not intended to be a register of <u>all</u> legislation / plans, but rather an examination of the key environmental protection objectives relevant to the Longford Town LAP. A summary of the most relevant plans is provided in the subsequent paragraphs.

**3.3 Figure 3.1** illustrates the links and inter-relationships between the Longford Town LAP and other key relevant international, national, regional and local plans.

#### Figure 3.1: Hierarchy of plans



## Key international plans and environmental protection objectives

**3.4** At the international level, **Directive 2001/42/EC [See reference** 30] on the assessment of the effects of certain plans and programmes on the environment (the 'SEA Directive') and **Directive 92/43/EEC [See reference** 31] on the conservation of natural habitats and of wild fauna and flora (the 'Habitats

Directive') are particularly significant as they require SEA and AA to be undertaken in relation to the Longford Town LAP. These processes should be undertaken iteratively and integrated into the development of the plan in order to ensure that any potential negative environmental effects (including on European-level nature conservation designations) are identified and can be mitigated.

**3.5** A number of international policies set out high-level strategic objectives for developing safe, resilient and sustainable communities. The Longford Town LAP aims to address several UN Sustainable Development Goals set out in the **2030 Agenda for Sustainable Development** (2015) **[See reference 32]**, including:

- SDG 1: No Poverty
- SDG 2: Zero Hunger
- SDG 3: Good Health and Wellbeing
- SDG 4: Quality Education
- SDG 5: Gender Equality
- SDG 6: Clean Water and Sanitation
- SDG 7: Affordable and Clean Energy
- SDG 9: Industry, Innovation and Infrastructure
- SDG 10: Reduced Inequalities
- SDG 11: Sustainable Cities and Communities
- SDG 12: Responsible Consumption and Production
- SDG 13: Climate Action
- SDG 15: Life on Land
- SDG 16: Peace, Justice and Strong Institutions

**3.6** At the European Union (EU) level there are several important directives that focus on protecting and conserving the natural environment which are relevant

to the Longford Town LAP. These include the **Air Quality Directive [See reference** 33], the **Water Framework Directive [See reference** 34], and the **Birds Directive [See reference** 35].

# Key national plans and environmental protection objectives

3.7 The Project Ireland 2040 - National Planning Framework (NPF) [See reference 36] is the national planning framework to guide development and investment in Ireland up to 2040. It is accompanied by the Project Ireland 2040 - National Development Plan (NDP) 2021-2030 [See reference 37] which sets out investment priorities. The two documents combine to form Project Ireland 2040. The National Strategic Outcomes (NSOs) of relevance to the Longford Town LAP are:

- NSO1: Compact growth.
- NSO 2: Enhanced regional accessibility.
- NSO 3: Strengthened rural economies and communities.
- NSO 4: Sustainable mobility.
- NSO 5: A strong economy supported by enterprise, innovation and skills.
- NSO 7: Enhanced amenities and heritage.
- NSO 8: Transition to a low carbon and climate resilient society.
- NSO 9: Sustainable management of water, waste and other environmental resources.
- NSO 10: Access to quality childcare, education and health services.

**3.8** Growth of the Eastern and Midland Region is a clear priority in both the NPF and NDP, with growth in population (to around 2.85 million) and employment (to 1.34 million) targeted. The NPF recognises the strategic importance of the Midlands stating that:

*"its central location in Ireland can be leveraged to enable significant strategic investment to a greater extent than at present, supported by a sustainable pattern of population growth, with a focus on strategic national employment and infrastructure development, quality of life and strengthening the urban cores of the county towns and other principal settlements"* (p.33).

**3.9** There are numerous National Policy Objectives relevant to the Longford Town LAP, including those which focus on future growth and development of Ireland's rural areas; town regeneration and placemaking; addressing connectivity gaps; sustainable housing development and job creation; improvements in quality of life and place; and delivering inclusive places for diverse needs, including for ageing populations and for young people.

**3.10** The **Town Centre First Policy [See reference** 38] seeks to target resources towards towns. It sets out a range of actions which collectively will create the framework required to help build sustainable vibrant town centres. The Town Centre First Policy supports providing *"a mix of housing typologies and tenures to cater for diverse communities in terms of age, income and mobility".* Investment programmes, including the Croí Cónaithe Fund and Urban Regeneration and Development Fund, support a proactive approach to rejuvenating towns and villages in Ireland.

3.11 The Housing for All – a New Housing Plan for Ireland [See reference

39] is the Government's housing plan to 2030. The Government's vision for the housing system over the longer term is to achieve a steady supply of housing in the right locations with economic, social and environmental sustainability built into the system. It is estimated that Ireland will need an average of 33,000 new homes to be provided each year from 2021 to 2030. It outlines the following initiatives to support housing in towns and villages:

- New guidance on the preparation of County Development Plans to ensure appropriate zoning and density levels.
- A new Croí Cónaithe Fund to service sites and refurbish vacant properties in regional towns and villages.

A new Compulsory Purchase Order (CPO) Programme to tackle vacancy levels in towns and villages.

**3.12** The **Climate Action Plan 2023 [See reference** 40] charts a course to reduce greenhouse gas emissions to meet our commitments to a 51% reduction in emissions by 2030 and to reach net zero no later than 2050. There are numerous actions in the Climate Action Plan, classified into several topic areas: governance, a just transition, citizen engagement, the public sector, carbon prices, electricity, industry, the built environment, transport, agriculture, land use / land use change / forestry, the marine environment, the circular economy, and international climate action. Ten actions are identified to achieve a just transition in the Midlands region which includes County Longford, however, those of most relevance to Longford Town include:

- Supporting regeneration, repurposing and sustainable development of walking and cycling tracks and trails, and waterways.
- Supporting the decarbonisation of public and private local rural bus routes.
- Supporting the installation of publicly available fast and high-powered charge point infrastructure.

**3.13** The Government is also currently in the process of developing Section 28 Ministerial Guidelines for planning authorities on **Sustainable and Compact Settlements** which will supersede the current Section 28 Ministerial Guidelines for planning authorities on Sustainable Residential Development in Urban Areas issued in 2009 [See reference 41].

**3.14** Other national plans and strategies of relevance to the Longford Town LAP include:

- the Draft River Basin Management Plan for Ireland 2022-2027 (RBMP) which sets out a programme of measures, to protect and where necessary restore bodies of water in Ireland, building on progress under the previous plan.
- the National Landscape Strategy for Ireland 2015-2025 [See reference 42] which reinforces the importance of all landscapes, not just exceptional

or scenic landscapes, and the need to positively manage landscape change.

- Ireland's 4th National Biodiversity Action Plan (Draft for Public Consultation) [See reference 43] sets out objectives and actions for the conservation and restoration of biodiversity in Ireland. The Draft Plan sets the national biodiversity agenda for the period 2023-2027 and aims to deliver the transformative changes required to the ways in which we value and protect nature.
- Heritage Ireland 2030 [See reference 44] sets out the values, principles, strategic priorities to guide and inform the heritage sector over the next decade.
- Cleaning Our Air: Public consultation to inform the development of a National Clean Air Strategy [See reference 45] aims to inform the development of a National Clean Air Strategy in order to address the challenges and impacts of air pollution. It provides a background to the national, EU and international approaches to improving air quality and seeks to set out the main sectoral issues in relation to air quality which are of relevance, and for which further actions could be considered in the strategy.
- National Sustainable Mobility Policy [See reference 46] sets out a strategic framework to 2030 for active travel (walking and cycling) and public transport journeys to help Ireland meet its climate obligations. It is accompanied by an action plan to 2025 which contains actions to improve and expand sustainable mobility options across the country by providing safe, green, accessible and efficient alternatives to car journeys. It also includes demand management and behavioural change measures to manage daily travel demand more efficiently and to reduce the journeys taken by private car.
- Healthy Ireland Framework [See reference 47] was launched in 2013 as a strategic framework to improve the health and well-being of the nation. The Framework and associated Healthy Ireland Strategic Action Plan 2021-2025 [See reference 48] supports reduction of health inequalities, improved access to services and the development of healthy living environments.

### Key regional / local plans and environmental protection objectives

**3.15** The **Regional Spatial and Economic Strategy for the Eastern and Midlands Region (RSES) 2019-2031 [See reference** 49] sets out the framework to direct future growth in the Eastern and Midlands Region over a decade. It provides a spatial strategy, an economic strategy, a metropolitan plan for the Dublin area, an investment framework and a climate action strategy for the region. County Longford falls under the jurisdiction of the Eastern and Midlands Region RSES. Longford is identified as a 'Key Town' in the RSES, which should provide for *"sustainable, compact, sequential growth and urban regeneration in the town core ... by consolidating the built footprint through a focus on regeneration and development of identified Key Town centre infill / brownfield sites"* (p.45).

**3.16** The RSES identifies the following Regional Policy Objectives (RPOs) specifically for Longford Town:

- RPO 4.59: To enhance accessibility and sustainable mobility within the town centre by improving links between the core and surrounding areas through the further integration of public transport, walking and cycling facilities.
- RPO 4.60: Support the development of Longford as a tourism hub having regard to its accessibility to key tourist destinations in the Region including Centre Parcs, and proximity to natural amenities, recreational opportunities and the town's location on the Rebel Longford Trail.
- RPO 4.61: Support social inclusion measures including the revitalisation of areas by physical regeneration, planning, investment and community development and measures to improve educational attainment levels, up skilling in key competencies and skills acquisition.
- RPO 4.62: Support the plan-led development and regeneration of publicly owned land banks in the town for residential, employment, education, community, cultural and recreational opportunities and the consolidation of

the town centre and the enhancement and linking of brownfield and outlying sites to the town centre, with a focus on the regeneration of underused buildings and strategic sites

- RPO 4.63: Support Longford Town as a strategic portal to the northwest and south in recognition of its location at the junction of the N55; M4/N4 Dublin/Sligo and N5; due to its proximity to the regional growth centre of Athlone; and support its role as a strategic employment centre.
- RPO 6.19: Support the local strategies that are already in place to link the River Shannon Blueway, The Royal and Grand Canal Greenways and the proposed Barrow Blueway right across the Midlands, incorporating the towns of Longford, Athlone, Mullingar, Tullamore and Portarlington.

**3.17** The **Longford County Development Plan 2021-2027 [See reference** 50] sets out the planning policies and objective for the sustainable development of the county.

County Policy Objective 4.9 states that the Council will prepare and implement a Local Area Plan (LAP) for Longford Town to align with the policy objectives of the NPF, Eastern and Midlands RSES and Longford County Development Plan 2021-2027, within two years from the adoption of the Longford County Development Plan 2021-2027. Any such LAP will be informed by a LTP to be prepared for Longford Town. Accordingly, a LAP and separate LTP is to be prepared for Longford Town.

**3.18** The County Development Plan sets out a number of County Policy Objectives (CPOs) relating to climate change, settlement strategies, transport, infrastructure, energy and communications, regeneration, placemaking, economic development, the rural economy, tourism, cultural heritage, the natural environment, green infrastructure, landscape character and development management standards. Many CPOs are relevant to Longford Town however CPOs which are specific to Longford Town are set out below:

- Support the role and function of Longford Town as the principal economic driver and focus of investment for the county (i.e. a 'Key Town' as identified by the RSES) (CPO 4.7 – 4.9).
- Support and prioritise regeneration opportunities in Longford Town including enhanced accessibility and sustainable mobility, town centre improvements, developing the town as a tourism hub, regeneration at the River Camlin, the Camlin Quarter, the Ballyminion area, improved linkages and wider regeneration (CPOs 6.62 – 6.80).
- Promote regional-scale employment in the Primary Economic Growth Centre of Longford Town and promote the town's role as a key hub for employment, enterprise, tourism and innovation (CPOs 8.26 – 8.33).
- Improve the retail and high-street environment of Longford Town (CPOs 8.76 8.79).
- Protect the character of the Architectural Conservation Area in Longford Town (CPOs 11.27 – 11.29).
- Encourage a residential density of 35-40 units/ha in Longford town centre (CPO 16.17).

**3.19** A Local Transport Plan for Longford Town is currently being prepared which aims to establish a strategic framework for the future development of transport infrastructure within Longford Town and its environs.

**3.20** A prime opportunity exists for the regeneration of Longford Town, with a particular focus on the Camlin Quarter. In 2019, the **Camlin Quarter Urban Design and Economic Framework [See reference** 51] was published which outlines a framework to guide the enhancement and development of Camlin Quarter as a connected, competitive, and creative environment in the historical heartland of Longford Town.

A detailed review of the key international, European, national, regional and local plans of relevance to the Longford Town LAP is detailed in **Appendix A**.

# Implications of the policy review for the Longford Town LAP

**3.21** The following paragraphs detail the implications of the policy review for the Longford Town LAP for each SEA topic.

### Biodiversity, flora and fauna

**3.22** In order to align with international, national, regional and local policies, the Longford Town LAP should seek to protect and enhance ecological features and biodiversity and encourage habitat restoration or creation. The Longford Town LAP should seek to ensure that environmental pollution from future development is minimised in order to protect land, water and air quality.

**3.23** The LAP should seek to take the following themes into account: conservation; creation; connection; and celebration. The LAP should embed the principle of environmental net gain and tackling invasive species.

The SEA is able to respond to this through the inclusion of Environmental Protection Objectives relating to the protection and enhancement of biodiversity, air quality, water and soil resources.

### Population and human health

**3.24** In order to align with international, national, regional and local policies, the Longford Town LAP should seek to provide open spaces and green infrastructure of sufficient quality to meet the needs of the people of Longford Town; to encourage healthy and active lifestyles; to promote economic growth and the generation of employment opportunities; create fair, safe and inclusive

communities; to reduce inequality in health and wellbeing; and to improve the sustainable transport network within Longford Town. The LAP should seek to create and maintain safe and attractive public spaces that encourage people to walk and cycle, promote a sense of place and reduce the need to travel. The LAP should seek to provide opportunities for education, skills and employment that will help all to succeed in life and advance equality of opportunity.

The SEA is able to respond to this through the inclusion of Environmental Protection Objectives relating to health and wellbeing, economy and education, social inclusion and sustainable transport.

### **Climatic factors**

**3.25** In order to align with international, national, regional and local policies, the Longford Town LAP should seek to ensure that new development reduces carbon emissions, is energy efficiency, and promotes the use of renewable energy sources and sustainable construction methods and materials. The Longford Town LAP should also ensure that new development is designed to be resilient to climate change impacts such as the increased likelihood of extreme weather events and flooding. The Longford Town LAP should also encourage a modal shift towards public transport, walking and cycling and reduce the need to travel by car.

The SEA is able to respond to this through the inclusion of Environmental Protection Objectives relating to the mitigation and adaptation to climate change including minimising greenhouse gas emissions; promoting energy efficient developments and sustainable construction; promoting the use of renewable energy in development; reducing the risk of flooding; and supporting increased use of sustainable transport.

### Air

**3.26** In order to align with international, national, regional and local policies, the Longford Town LAP should seek to reduce air pollutant emissions.

The SEA is able to respond to this through the inclusion of Environmental Protection Objectives relating to protecting and improving air quality.

### Soil

**3.27** In order to align with international, national, regional and local policies, the Longford Town LAP should seek to minimise adverse impacts on the soil environment.

The SEA is able to respond to this through the inclusion of Environmental Protection Objectives relating to the protection and enhancement of soil resources and geological assets.

### Water

**3.28** In order to align with international, national, regional and local policies, the Longford Town LAP should seek to minimise adverse impacts on the water environment.

The SEA is able to respond to this through the inclusion of Environmental Protection Objectives relating to the protection and enhancement of water quality and quantity.

# Cultural heritage including architectural and archaeological heritage

**3.29** In order to align with international, national, regional and local policies, the Longford Town LAP should seek to protect heritage and cultural assets (both designated and undesignated), and local character and distinctiveness; and to improve access to heritage assets.

The SEA is able to respond to this through the inclusion of Environmental Protection Objectives relating to the conservation of the historic environment and the character of landscapes and townscapes, and the improvement of access to heritage assets.

### Landscape

**3.30** In order to align with international, national, regional and local policies, the Longford LAP should seek to protect and enhance valued landscapes; protect and enhance the quality and distinctiveness of the townscape; and to ensure that new development is designed to be sympathetic to local character and history including the surrounding built environment and landscape setting.

The SEA is able to respond to this through the inclusion of Environmental Protection Objectives relating to the protection of the character and visual amenity of landscapes / townscapes.

### Material assets

**3.31** In order to align with international, national, regional and local policies, the Longford Town LAP should seek to develop sustainable compact development with integrated infrastructure; to prevent loss or sterilisation of minerals from new development; and to ensure the effective management of waste and the efficient use of minerals during the construction of new development.

The SEA is able to respond to this through the inclusion of Environmental Protection Objectives relating to avoiding the sterilisation of mineral resources; waste management; and the efficient use of land and natural resources.

# Chapter 4 Natural capital and ecosystem services

**4.1** Longford Town's natural capital comprises its renewable and non-renewable resources (e.g. plants, animals, air, water, soils, minerals) that combine to yield a flow of ecosystem services that provide benefits to people. These benefits can include clean air and water, a stable climate, protection from floods, recreation, etc. Managing natural capital so that it can continue to deliver the ecosystem services that give us these benefits is important in order to ensure sustainable development. Unmanaged natural capital risks the continued degradation and depletion of these assets, and in turn, of their capacity to provide the economy and society with the ecosystem benefits that they depend on.

**4.2** Ecosystems are multifunctional communities of living organisms interacting with each other and their environment. Ecosystems provide a series of services for human well-being (ecosystem services) either directly or indirectly contributing towards human wellbeing. There are four main types of ecosystem services [See reference 52]:

- Provisioning services are the products obtained from ecosystems such as food, fresh water, wood, fibre, genetic resources and medicines.
- Regulating services are defined as the benefits obtained from the regulation of ecosystem processes such as climate regulation, natural hazard regulation, water purification and waste management, pollination or pest control.
- Support services highlight the importance of ecosystems to provide habitat for migratory species and to maintain the viability of genepools.
- Cultural services include non-material benefits that people obtain from ecosystems such as spiritual enrichment, intellectual development, recreation and aesthetic values.

**4.3** The following natural capital and ecosystem services issues are relevant to this SEA and will be taken into account in the preparation of the Longford Town LAP:

- Air quality.
- Noise pollution.
- Light pollution.
- Water quality and integrated catchment management including interactions with soil.
- Soil and vegetation carbon, which helps to regulate greenhouse gas emissions.
- Soil / geological storage of water, contributing towards flood control.
- Natural resources supporting energy production and recreation.

# Chapter 5 Biodiversity, flora and fauna

### **Baseline information**

Due to the potential for effects from the implementation of the Longford Town LAP to extend beyond the Longford Town boundary, a description of the baseline information relevant to both Longford Town and County is provided in the subsequent paragraphs in relation to 'biodiversity, flora and fauna'.

### Current baseline information

**5.1 Figure 5.1** illustrates the location and extent of biodiversity sites in Longford. There is a large diversity of species and habitats within County Longford, many of which have been designated because of their importance at European and national level. Longford's varied landscape of upland areas, low-lying peatland and lakes support a range of biodiversity, wildlife and habitats.

**5.2** Lough Ree is the third largest lake in Ireland and is situated in an icedeepened depression in Carboniferous limestone on the River Shannon system between Lanesborough and Athlone. It is designated as both a Special Area of Conservation (SAC) and Special Protection Area (SPA). It is one of the most important sites in the midlands for wintering waterfowl, with nationally important populations of Little Grebe, Whooper Swan, Golden Plover, Common Tern, and Lapwing. There are currently seven other SACs in County Longford **[See reference 53]**:

■ SAC 002341 Ardagullion Bog SAC.

- SAC 002346 Brown Bog SAC.
- SAC 002348 Clooneen Bog SAC.
- SAC 000448 Fortwilliam Turlough SAC.
- SAC 001818 Lough Forbes Complex SAC.
- SAC 002202 Mount Jessop Bog SAC.
- SAC 002201 Derragh Bog SAC.

**5.3** There are currently three other SPAs in County Longford. These designations are typically wetlands, bogs, and lakes [See reference 54]:

- SPA 004101 Ballykenny-Fishertown Bog SPA.
- SPA 004061 Lough Kinale & Derragh Lough SPA.
- SPA 004045 Glen Lough SPA.

**5.4** Other relevant European sites connected to the county via hydrological links include:

- UK9020071 Upper Lough Erne SPA.
- UK0016614 Upper Lough Erne SAC.
- SPA 004151 Donegal Bay SPA.
- SAC 002241 Lough Derg-North East Shore SAC.
- SPA 004058 Lough Derg (Shannon) SPA.
- SPA 002165 Lower River Shannon SPA.
- SPA 004077 River Shannon and River Fergus Estuaries SPA.

**5.5** Further detail regarding the qualifying features and key sensitivities of European designated sites and others within 15km of the study area (and those that are hydrologically linked to the study area) will be detailed in the forthcoming Screening for Appropriate Assessment of the Longford Town LAP.

**5.6** County Longford contains six Natural Heritage Areas, all of which are designated as raised boglands [See reference 55]:

- 000422 Aghnamona Bog NHA (peatlands).
- 000691 **Rinn River NHA** (peatlands).
- 000985 Lough Kinale and Derragh Lough NHA (peatlands and birds).
- 001423 Cloonagheeher Bog NHA (peatlands).
- 001448 Forthill Bog NHA (peatlands).
- 001450 Mount Jessop Bog NHA (peatlands).

**5.7** In addition to these, there are currently 17 proposed NHAs (pNHA) that are awaiting designation to NHA status. These non-statutory designations are primarily bogs and lakes [See reference 56]:

- 000440 **Lough Ree pNHA**.
- 000442 Brown Bog pNHA.
- 000445 Clooneen Bog pNHA.
- 000447 Derrymore Bog pNHA.
- 000448 Fortwilliam Turlough pNHA.
- 001818 Lough Forbes pNHA.
- 002069 Ardgullion Bog pNHA.
- 001822 Carrickglass Demesne pNHA.
- 001821 Cordara Turlough pNHA.
- 001444 **Derry Lough pNHA**.
- 001687 Glen Lough pNHA.
- 00449 Lough Bannow pNHA.
- 001819 Lough Bawn pNHA.
- 000992 Lough Gowna pNHA.

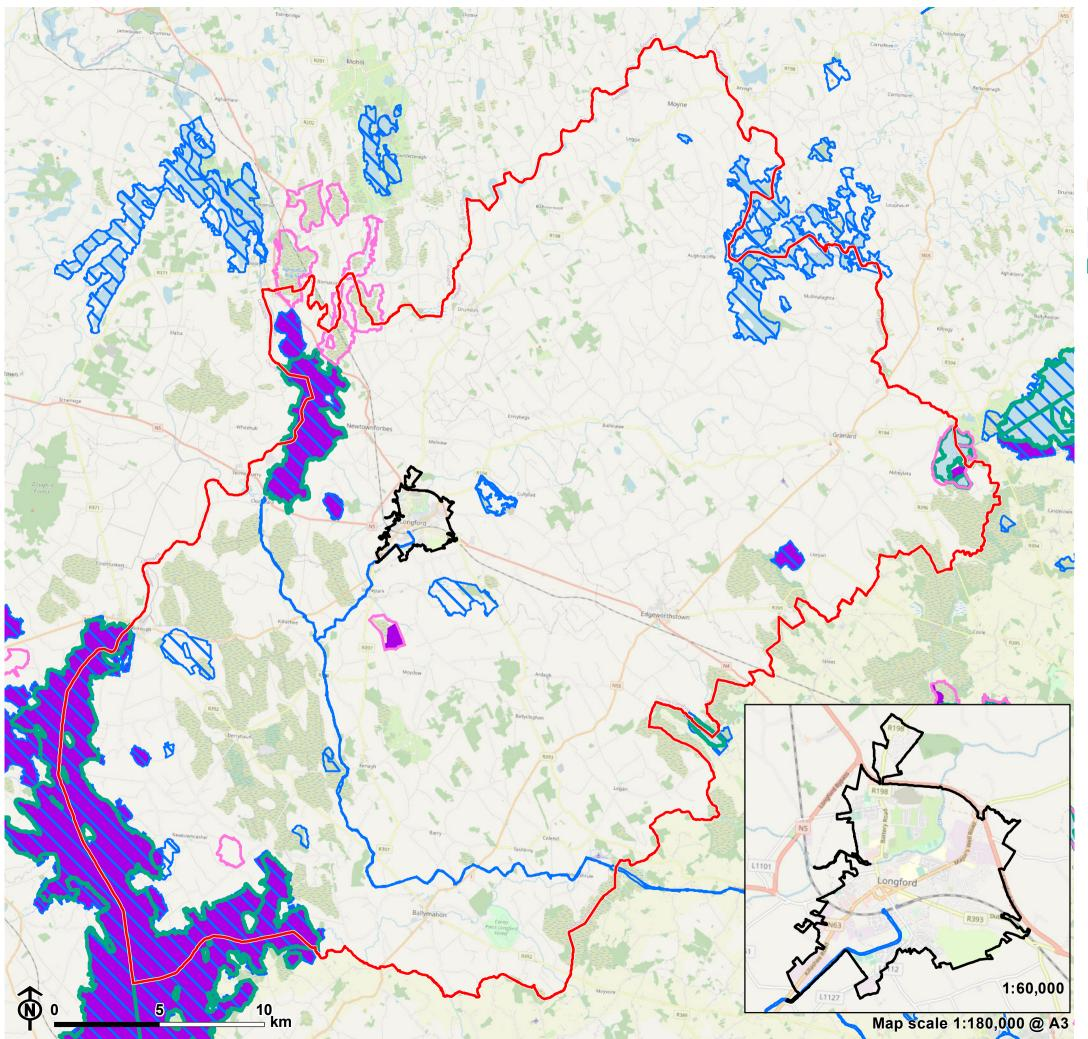
- 001449 Lough Naback pNHA.
- 001443 Lough Slawn pNHA.
- 002103 Royal Canal pNHA.

**5.8** Within Longford Town there is one pNHA, the Royal Canal. The Royal Canal pNHA begins approximately 200m from Longford train station and follows the canal south towards Ballymacormick. The pNHA forms a link between Longford and Dublin, connecting designated and undesignated sites across the country. There are no other protected sites within Longford Town.

**5.9** There are 13 ancient and long-established woodland sites in the county, the largest being Clonguish Woods (Castle Forbes) and Annagh Wood (Castle Forbes) (long-established woodland; evidence not ancient) [See reference 57]. All ancient and long-established woodland sites in County Longford are illustrated in **Figure 5.2**. There are no ancient and long-established woodland sites in Longford Town.

**5.10** There are no National Parks or National Nature Reserves in County Longford.

**5.11** Beyond the boundaries of designated sites, there are further areas that provide important habitats for flora and fauna, including vulnerable species. A wetland field survey undertaken in 2019 identified 18 wetland sites deemed to be of 'county conservation value' (Ballin Lough and Kileen Bog) or of 'high local conservation value' (Lough Sallagh; Black Lough; Kileen Lough; Currygrane Lough; and Kileen Pond North-Ballin Lough) [See reference 58]. The network of hedgerows across the county provides valuable links for the movement and dispersal of species. The Longford Hedgerow Study [See reference 59] identified 9,903 km of hedgerows in County Longford. Longford Town also contains areas of woodland, trees, hedgerows, rivers, streams and other landscape features that form part of the ecological network.



© OpenStreetMap (and) contributors, CC-BY-SA

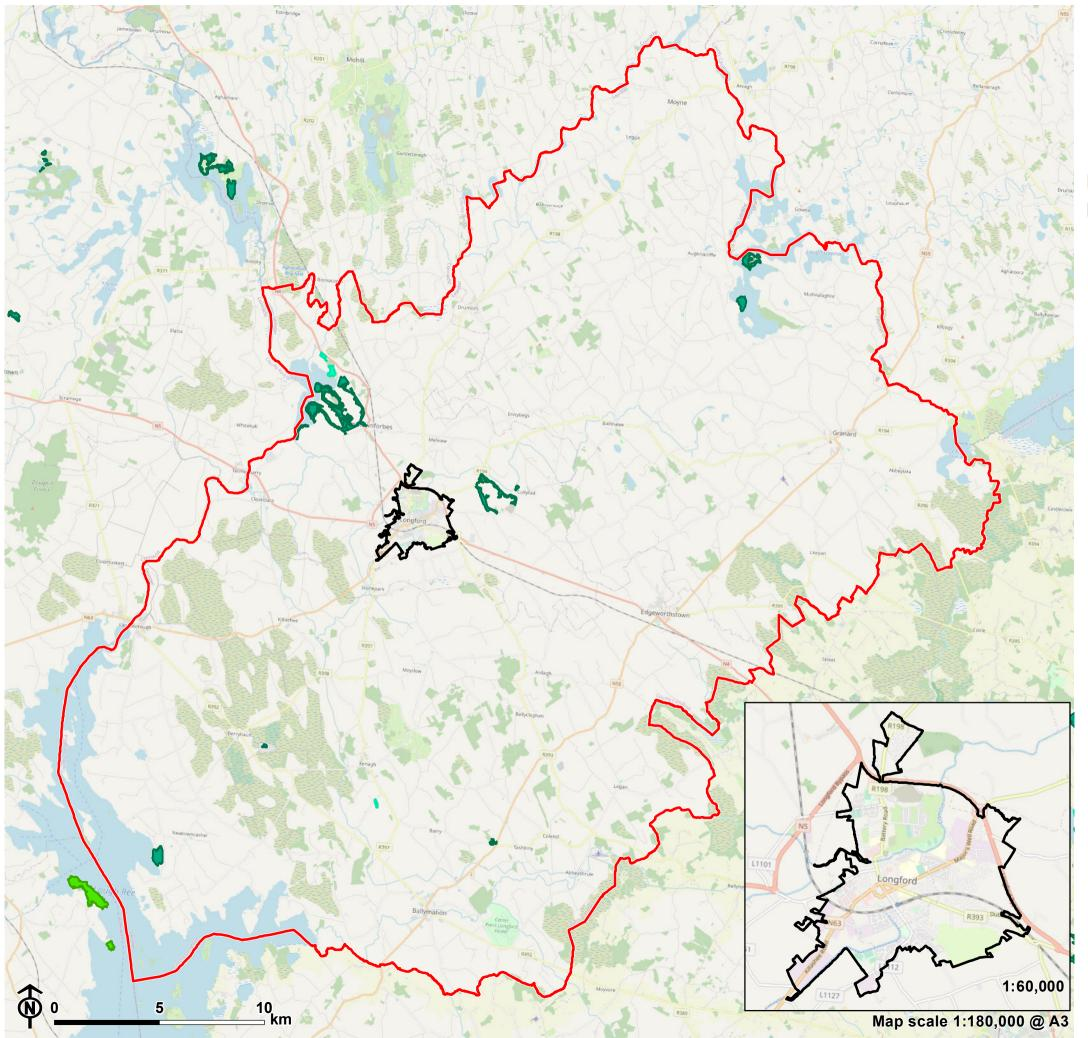
CB:AHB EB:mcginley\_m LUC FIG5\_1\_BiodiversitySites\_A3L 23/03/2023 Source: Longford CC, DCHG, OSM



#### Figure 5.1: Biodiversity Sites

- Longford County
- Longford Town LAP Study Area
  - Natural Heritage Area (NHA)
  - Special Protection Area (SPA)
- **Proposed Natural Heritage Area (pNHA)** 
  - Special Area of Conservation (SAC)





© OpenStreetMap (and) contributors, CC-BY-SA

CB:AHB EB:mcginley\_m LUC FIG5\_2\_AncientWoodlandSites\_A3L 09/03/2023 Source: Longford CC, DCHG, OSM

SEA of the Longford Town Local Area Plan Longford County Council



# Figure 5.2: Ancient and long established woodland sites

- Longford County
- Longford Town LAP Study Area

#### Ancient and long established woodland sites

- Possible ancient woodland
- Ancient woodland
- Long-established woodland



### Projected baseline information

**5.12** At national level, assessment of Ireland's biodiversity shows that a significant portion of the country's biodiversity is in a vulnerable state. Without substantial change to existing trends there is unlikely to be significant increase in the pressures on biodiversity in coming decades from agricultural practices, forestry and fisheries, natural system modifications, mining and quarrying, climate change, pollution and invasive and problematic species [See reference 60]. It is difficult to predict future changes in the baseline for biodiversity, flora and fauna. However, previous trends have shown that development can have both direct and indirect effects (e.g. lighting, noise, etc.) and adverse and beneficial impacts on biodiversity, flora and fauna. Development can cause loss and damage to habitats, but innovative design and the creation of green corridors can help offset such impacts and even enhance biodiversity at local level.

5.13 Within Longford, the proposed Mid Shannon Wilderness Park will include Lough Ree, the rivers Shannon, Inny and Camlin, the Royal Canal, Newcastle Wood and other forests and the future rehabilitated Bord na Móna bogs. The project aims to strengthen the integration of tourism and natural heritage, and to reconcile tourism development with conservation of biodiversity. It is also proposed to create a dedicated Lough Ree Biosphere Reserve, due to rich natural heritage of the lake, raised bogs and wetlands. The proposed Biosphere Reserve project is a collaboration between the relevant local authorities including Longford County Council, Bord na Móna and the National Parks and Wildlife Services, Waterways Ireland and Fáilte Ireland. Whilst encouraging recreation and tourism in the area, the Wilderness Park also aims to enhance local biodiversity though management of rehabilitated bogs and maintenance of biodiversity corridors across much of the south of County Longford. The Mid Shannon Wilderness Park Plan [See reference 61] suggests that the park will form biodiversity and recreational connections across much of the south-west of County Longford, all the way to Longford Town via the Royal Canal.

**5.14** The Royal Canal reflects the county's transport past and has received significant resources for blueway/greenway development at a national level.

The Royal Canal Greenway project is planned to be the longest greenway in Ireland (144km in length). There is potential the blueway/greenway to be utilised as a wildlife corridor to prevent fragmentation of habitats and allow migration of species under climate change pressure.

## Key environmental issues and likely evolution without the Longford Town LAP

**5.15** Longford contains many areas of high ecological value including the Royal Canal pNHA in Longford Town. Development proposed in the Longford Town LAP has the potential to put pressure on these sites including through disturbance and damage from recreational use, air pollution, and loss of functionally linked habitat. Although designated sites represent the most valued habitats, the overall ecological network is important for biodiversity as a whole. Fragmentation and erosion of habitats and the ecological network in the town is an ongoing threat to biodiversity.

**5.16** If the Longford Town LAP was not implemented, it is considered that adequate protection would be afforded to Longford's habitats and species through policies in the Longford County Development Plan (most notably through the policies in Chapter 12: Natural Heritage and the Environment, and in particular policies CPO 12.1- CPO 12.85) as well as through the statutory protection of certain habitats and species. However, without the Longford Town LAP it is possible that future development could be sited inappropriately and adversely impact biodiversity sites, even if indirectly. The LAP presents an opportunity to manage the sensitivities of the sites and biodiversity networks, for example by locating development away from the most sensitive locations, provide for new green infrastructure, and ensure that growth does not adversely affect their current condition but where possible contributes to their improvement.

## Corresponding Environmental Protection Objectives in the EPO Framework

- Environmental Protection Objective 1: Biodiversity, flora and fauna -Conserve and enhance Longford's biodiversity including designated sites, habitats and protected species.
  - Does the LAP conserve and enhance designated and undesignated ecological assets, including promoting habitat connectivity; avoiding fragmentation; and adverse impacts on habitats and species from development-related changes to air quality, water quality and quantity, noise levels and light levels?
  - Does the LAP maintain and enhance the nature network of ecological assets and green/blue spaces, taking into account the impacts of climate change?

# Chapter 6 Population and human health

### **Baseline information**

Due to the potential for effects from the implementation of the Longford Town LAP to extend beyond the Longford Town boundary, a description of the baseline information relevant to both Longford Town and County is provided in the subsequent paragraphs in relation to 'population and human health'.

Although preliminary results from the 2022 Census have been released, the full 2022 Census data will not be available until April 2023. Therefore, reference is made to the 2016 Census data, where more up-to-date data is not available.

### Population

### **Current baseline information**

6.1 County Longford is the fourth smallest county in area and the second smallest county in terms of population in Ireland. According to preliminary results from the 2022 Census, the population of County Longford is 46,634 [See reference 62]. The population is relatively well distributed across each Municipal District (MD) in the county with 16,046 people within Longford MD; 10,674 people within Granard MD; and 14,153 people within Ballymahon MD,

with relatively higher concentrations around the larger towns of Longford Town, Ballymahon, Granard, Lanesborough and Edgeworthstown.

**6.2** Overall, the population distribution within County Longford has remained relatively consistent over time **[See reference** 63]. According to the 2016 Census, 34.2% of the population were living in urban settlements in Longford whilst 65.85% were living in smaller towns and villages, as well as in the rural remainder of the county.

County Longford has seen a significant increase in population in recent years. The county saw the highest population growth in Ireland between 2016 Census and 2022 Census (+14.1%), above the national average (+7.6%). At the time of writing, the 2022 Census figures are the preliminary figures from June 2022 and are subject to change, for example, the population increase in Longford may be reduced once 'not normally resident' population is stripped out as the high population increase may be attributable to people staying at Centre Parcs.

**6.3 Table 6.1** sets out the population change in County Longford since Census 1996. Since 2006, Longford's population has increased at a rate greater than the national average [See reference 64].

Census year	Population of Longford	Percentage change since previous Census – Longford (%)	Percentage change since previous Census – Ireland (%)
1996	30,166	-0.4	+2.8
2002	31,068	+3.0	+8.0
2006	34,391	+10.7	+8.2

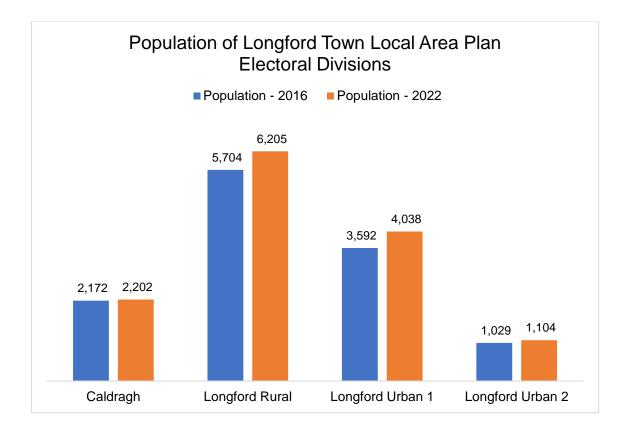
#### Table 6.1: Population change in County Longford

Census year	Population of Longford	Percentage change since previous Census – Longford (%)	Percentage change since previous Census – Ireland (%)	
2011	39,000	+13.4	+8.2	
2016	40,873	+4.8	+3.8	
2022	46,634	+14.1	+7.6	

**6.4** Longford Town is the largest settlement in County Longford in terms of population, economic activity, level of infrastructure and service and connectivity. The Longford Town Local Area Plan comprises the following Electoral Divisions (EDs) in the 2022 Census – Longford Urban 1, Longford Urban 2, Longford Rural and Caldragh. The population of these EDs in 2022 was 13,549 people, compared to 12,497 people in the 2016 Census. However, it should be noted that the EDs cover a larger area than the Longford Town LAP area, therefore population estimates are likely to be higher than within the actual LAP area.

**6.5** As illustrated in **Figure 6.1**, the population for each ED in the LAP study area has increased since the 2016 Census. The highest percentage increase has been in the Longford Urban 1 area with a 12.4% increase in population since the previous census, followed by Longford Rural at 8.8%, Longford Urban 2 at 7.3% and Caldragh with a 1.4% increase in population. The most densely populated areas being:

- Annaly Park / St. Michael's Road.
- Ardnacassa.
- McEoin Park.
- Park Road and adjoining estates.
- Templemichael.



#### Figure 6.1: Population of Longford Town Local Area Plan Electoral Divisions

**6.6** The average age in County Longford (36.8 years) is slightly below the national average (37.4 years), while the average age in Longford Town is even lower at 35.2 years, which is generally reflective of the slightly younger age profile within the broader Eastern and Midlands Region [See reference 65]. In County Longford, approximately 62.5% of the population are of working age (i.e. 15 to 64 years). The county has a large youth demographic, with approximately 25% of the population within the 0-19 years age group. 14.2% of the population are over 65 years which is above the national average of 13.4%.

### **Projected baseline information**

**6.7** The Implementation Roadmap for the National Planning Framework **[See reference** 66] predicted that County Longford would grow to 45,500 by 2026 and to 47,000 people by 2031 (based on population projection estimates from

2016 Census) **[See reference** 67]. The preliminary 2022 Census figures demonstrate that the county has already reached these figures with 46,638 inhabitants as of 2022 **[See reference** 68].

**6.8** The statistics from the 2016 Census indicate a strong current working age population within Longford, with a substantial young population which is significant in terms of sustaining future economic activity in the county. In line with national trends, the older population in Longford is projected to grow significantly, placing additional pressures on housing and social care services, as well as public transport services.

### Housing

### **Current baseline information**

**6.9** As outlined in the previous section, the county saw the highest population growth in Ireland between 2016 Census and 2022 Census (+14.1%), above the national average (+7.6%), however, there was only a 3.8% increase in housing stock between 2016 and 2022 [See reference 69].

**6.10** Census 2022 recorded a total housing stock of 19,292 units in County Longford, representing an increase of 701 units since Census 2016. 12.1% of the housing stock in the county was vacant during the 2022 census which is higher than the national average of 8% [See reference 70]. Longford also has a higher proportion of 'long-term vacant' dwellings in 2022 at 4.8% (i.e. 2,338 properties) compared to the national average of 2%. The primary reasons for vacancy were due to the property being a rental property (23%), the owner is deceased (16.7%) or the property is an abandoned farmhouse (14%) [See reference 71].

**6.11** In accordance with the requirements in the Housing for All – a New Housing Plan for Ireland [See reference 72], the Council prepared the Housing Delivery Action Plan [See reference 73] which sets out its approach to social

and affordable housing delivery for the period 2022 to 2026. The social housing targets for Longford are set out in **Table 6.2**. Within the period 2022-2026, the Council proposes to build 391 new social houses in the county. The majority of new houses will be delivered in Longford Town (144 houses). It is estimated in the Action Plan that 60% of delivery will be by the Council and 40% by Approved Housing Bodies. However, as the level of activity by Approved Housing Bodies is relatively low, Longford County Council may well exceed the 60% delivery target.

#### Table 6.2: Social housing targets for 2022-2026

Year	2022	2023	2024	2025	2026	Total
Build	75	74	76	82	83	391

**6.12** The type of homes to be delivered will be a mix of one, two, three and four bed houses. The current demand for two-bed homes is highest in the county at 45%, followed by three-bed homes at 38%, one-bed homes at 13% and fourbed homes at 4%.

**6.13** The Council proposes to use a combination of brownfield and greenfield sites to deliver its social housing programme. Currently, of the 95 units approved, 28% will be delivered on brownfield sites.

**6.14** The housing targets to meet the needs of people with a disability are set out in **Table 6.3**. Within the period 2022-2026, the Council proposes to build 36 new homes for people with a disability.

#### Table 6.3: Housing targets for people with disabilities

Year	2022	2023	2024	2025	2026	Total
Build	2	6	12	8	8	36

**6.15** Census 2016 recorded that there were 1,049 Irish Travellers in County Longford. Of the towns with a population of 1,500 or more persons, Longford Town had the second highest number of Irish Travellers with 730 persons. The biggest percentage increase from the previous census was in Longford Town where Traveller numbers increased by 40.8%. County Longford had the highest absolute increase in Traveller numbers of any county, increasing by 303. County Longford also had the highest number of Travellers per head of population, with 25.7 Travellers for every thousand people. The assessment of Traveller accommodation need / projected need identifies that there is a need of 108 units of accommodation to be provided over the five-year programme from 2019 to 2024 to cater for the existing demand and projected demand [See reference 74].

**6.16** Home ownership is the dominant tenure in Longford with 63.7% of households in this category in 2016. 17.4% were private rented and 14.6% were social housing **[See reference** 75].

**6.17** The level of affordable housing need is identified in an area using the Housing Need and Demand Assessment (HNDA) tool **[See reference** 76]. A high level of need is indicated where, of the total projected housing need in the county, over 5% of new households will not qualify for social housing but will also be constrained in accessing housing by their ability to rent or buy. Longford has a HNDA of less than 5% based on the assumptions of the current model. Over the period 2020 to 2021, a total of 178 applications for social housing support were refused based on income grounds (91 in 2020 and 87 in 2021). In total over that period 806 families were refused support for a variety of reasons. This demonstrates that a cohort of families need housing support.

**6.18** In 2021 €1,609,668 of loans were made to 19 families under the Local Authority Home Loan scheme, with €862,240 drawn down to-date. In 2020 loans totalling €2,429,260 were refused.

**6.19** According to the Pobal HP Deprivation Index, County Longford is the most deprived local authority area within the Midlands Region. In the absolute HP Deprivation scores only four Electoral District's (ED's) categorised as marginally

above average. The more affluent areas are situated in the wider environs of Longford Town and in the northwest of the County, while the east of the County in general is below the national average. The disposable income of County Longford residents estimated in 2018 from the CSO was  $\in$ 17,410 per capita, the fourth lowest in the State and compared to the national average of  $\in$ 21,270 and the Dublin figure of  $\in$ 24,969 per capita. Longford possesses the third lowest disposable income level of all Leinster counties.

Anecdotally there appears to be a strong demand for affordable housing in Longford.

**6.20** During the week of 23<sup>rd</sup> – 29<sup>th</sup> January 2023, 26 adults in County Longford accessed local authority emergency accommodation. Across the Midlands the total number of adults accessing emergency accommodation was 148 (making up 2% of the national total). Compared to other counties in the Midlands, Longford reported similar figures to County Laois (26 adults) and lower figures than County Offaly (46) and County Westmeath (50). 34 families in the Midlands accessed emergency accommodation during the same week in January, including 61 child dependents (family data is not available at county level). **[See reference 77]**.

### **Projected baseline information**

**6.21** County Longford aims to accommodate a substantial number of additional new homes with a total housing supply target of 2,568 units over the plan period from Q1 2022 to Q4 2027 inclusive. The Housing Supply Target (HST) for Longford Town from 2021 to 2027 is 1,304 residential units, with 100% able to be delivered within the existing settlement footprint of the town (35ha of brownfield infill) [See reference 78]. The settlement hierarchy set out in the RSES for the Eastern and Midland Regional Assembly Region [See reference 79] identifies Longford Town as a 'Key Town' i.e. a large economically active service and/or county town that provides employment for the surrounding areas and high-quality transport links and has the capacity to act as growth drivers to

complement the Regional Growth Centres (RCG) (there are no RCGs in County Longford however Athlone is the nearest in neighbouring County Westmeath). Longford Town will therefore have a higher residential density than other towns and the CDP identifies that there is sufficient capacity within the town to accommodate additional growth and maintain the approximately 25% share of County Longford's residents over the plan period. It is identified as the settlement targeted for most residential growth in the County.

**6.22** County Longford currently has a high proportion of housing stock that is vacant (12.1% in County Longford compared to the national average of 7.8%), however, the Government recently announced the Croí Cónaithe Fund which aims to support people by providing grants to refurbish vacant and derelict properties (the fund was previously applicable only to towns and villages, however, it has recently been extended to include all areas). The total grant available for bringing properties back into use is  $\in$ 50,000 which is likely to encourage the regeneration of vacant and derelict properties in Longford.

**6.23** In line with the national trend, there will be a need in the future to provide for more housing to meet the needs of the aging population, such as Age Friendly Homes, adaptable dwellings and supported living. Similarly, there will be a need to provide accommodation that meets the needs of everyone in the community, including members of the Travelling Community and people with disabilities.

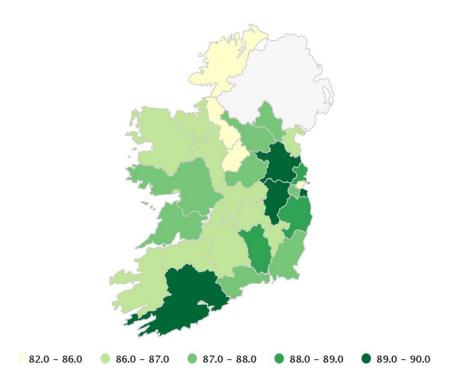
### Health

### **Current baseline information**

**6.24** Based on 2016 Census data, 85.3% of County Longford's population recorded that they were either in 'very good' or 'good' health. This is lower than the national average of 87%, and of the surrounding counties of Westmeath (87.3%), Cavan (87.4%), Roscommon (86.6%) and Leitrim (85.8%). Behind Dublin City and Cork City, County Longford had the lowest population in Ireland

who stated that their health was 'very good' or 'good' (see **Figure 6.2**) [See reference 80].

# Figure 6.2: Percentage of persons with 'very good' and 'good' health



**6.25** In the 2016 Census, Longford Town recorded the lowest number of people in 'very good' health (5,048 people; 50.4%) and the highest number of people in Ireland who stated that their health was 'bad' (245 people; 2.4%) or 'very bad' (43 people; 0.4%) [See reference 81] (see Figure 6.3). There is often a strong correlation between people reporting poor health and less affluent areas [See reference 82].

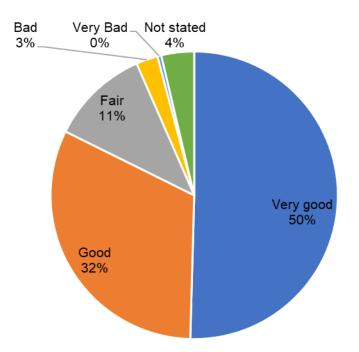


Figure 6.3: Health of residents in Longford Town (2016 Census)

**6.26** A recent report from the World Health Organisation (WHO) estimated that by 2025, obesity prevalence would increase in 44 out of 53 countries in the WHO European region. Of these, Ireland is estimated to have the highest prevalence of obesity, with 43% of the population projected to be obese by 2025. Being overweight or obese carries numerous health risks, including increased likelihood of type 2 diabetes, cancer, heart and liver disease, stroke and related mental health conditions. It is estimated this health issue places a cost of at least €1.13 billion on the HSE every year **[See reference 83]**. A breakdown of the proportion of the population of Longford who are overweight or obese is not available, however, it is assumed that the county experiences rates of obesity in line with the national average.

**6.27** Only 31% of Irish adults report to undertake at least 150 minutes of moderate physical activity per week, while only 19% of primary aged children and 12% of post-primary aged children report to take part in at least 60 minutes of moderate exercise per day [See reference 84]. A breakdown of the proportion of the population of Longford who are inactive is not available,

however, it is assumed that the county experiences rates of inactivity in line with the national average.

**6.28** Ireland has one of the highest rates of mental health illness in Europe with 18.5% of the population recorded as having a mental health illness such as anxiety, depression, bipolar disorder, or alcohol / drug use **[See reference** 85]. A breakdown of the proportion of the population of Longford who experience mental health issues is not available, however, it is assumed that rates of mental health issues in the county are in line with the national average.

**6.29** The COVID-19 pandemic highlighted health inequalities nationally, including the differences in people's health and well-being that result from the conditions in which they are born, grow, live, work and age. For example, the pandemic has impacted social and community networks, showing that lack of social contact has a detrimental impact on mental health (causing or facilitating anxiety and depression). It also had a negative impact on individual lifestyle factors such as lack of exercise and unhealthy diet, causing other health issues.

**6.30** Active travel helps to improve physical fitness and health, as well as mental health and wellbeing. As well as the health benefits from active travel, when more people walk or cycle and fewer journeys involve the car, community vibrancy, sociability, and cohesion are improved. Mental Health Ireland report that 39% of people exercise to improve their mental health and wellbeing [See reference 86]. A recent report by the Royal College of Surgeons in Ireland found that a lack of safe, active travel routes was a key factor in obesity and levels of inactivity, particularly in children [See reference 87].

**6.31** Baseline information for air quality in Longford is fully considered in **Chapter 8: Air.** Longford generally experiences good air quality. However, increased vehicle usage, burning of fossil fuels including peat for domestic purposes, and emissions from industry and agricultural practices are a threat to air quality in the county. The most pronounced areas in relation to air pollution are built-up urban areas and major transport routes, including along the Dublin to Sligo rail line and the four national roads (N4, N5, N55 and N63). Air pollution is associated with a number of adverse health impacts and is recognised as a

contributing factor in the onset of heart disease, lung cancer, stroke, and both chronic and acute respiratory diseases, including asthma [See reference 88]. It is estimated that there are approximately 1,300 premature deaths annually in Ireland due to poor air quality from fine particulate matter [See reference 89]. Pollution particularly affects the most vulnerable in society such as children, the elderly, and those with existing heart and lung conditions. There is also often a strong correlation between poor air quality areas and less affluent areas.

**6.32** Noise is a common problem arising from transport and heavy industry, and studies have shown it can have major negative direct and indirect effects on health and well-being, on quality of life, and on wildlife. Exposure to noise can increase stress levels, disrupt communications and disturb sleep. There is scope for noise emissions from transport to be reduced by reducing the number of cars on the road, supporting a modal-shift to active travel, and developing green infrastructure along transport corridors.

### **Projected baseline information**

**6.33** Given that the county, particularly Longford Town, has performed poorly for perception of personal health against neighbouring local authority areas, it is likely to continue to do so without intervention. However, the Longford Town LAP has the potential to have a positive effect on the health and wellbeing of the population of Longford by encouraging active lifestyles through the provision of sufficient quality open spaces / recreational resources and active travel routes. As more people engage in physical activity, their physical and mental health will improve.

**6.34** There is a direct relationship between air quality levels, traffic and congestion and health issues. The predicted growth of Longford's population as outlined in the Longford County Development Plan [See reference 90] will inevitably result in an increase in road-based traffic and congestion which will adversely affect the air quality in the county, particularly in Longford Town. In the 2016 Census, Longford Town recorded the highest number of people in Ireland who stated that their health was 'bad' or 'very bad' (2.9%) [See reference 91] and these health issues may be exacerbated by the predicted

increase in transport-related emissions. Conversely, increasing the provision of active travel routes in Longford is likely to reduce transport-related emissions, thereby improving air quality and the health and wellbeing of Longford's population.

### Access to services, facilities, and open spaces

#### **Current baseline information**

**6.35** Good and equitable accessibility to services, facilities and open spaces is vital to the health and well-being of a community. Services and facilities include hospitals and GPs, recreational resources, food retailers, employment and education centres, and other aspects of social infrastructure such as community centres and places of worship.

**6.36** The most recently available census data, the 2016 Census, shows that there is a high proportion of residents in County Longford commuting to other areas for employment, averaging commuting distances of approximately 20km. The majority of commuting trips are by car at 61% and 70% in the county and town, respectively. The number of commuting trips by car nationally is 66%, which demonstrates the above average level of car dependency in Longford Town **[See reference 92]**. Walking is the only other significant mode of transport used to travel to work and school, with 19% of people walking to work and 30% of students walking to school. Only 1% of people use public transport to go to school. Cycling has a particularly low level of usage in the town, accounting for only 2% of journeys to work and 1% of journeys to school.

**6.37** As detailed in **Chapter 13: Material assets**, there are several constraints to the existing active travel network in Longford which impede active travel to key services and facilities, including:

 Lack of safe crossings and facilities (especially at roundabouts and on Longford Main Steet).

- Fragmentation and variable quality of the cycle network.
- Lack of permeability between key areas in the town and to key destinations (e.g. schools, train station, etc.).
- Lack of footpaths, or only on one side, particularly around the edges of Longford Town.
- Limited cycling facilities in Longford Town (Main Street / Earls Street).
- Physical barriers to the active travel network from the rail and national road infrastructure, and waterways.

**6.38** Similarly, **Chapter 13: Material assets**, identifies the following constraints to the public transport network which may account for the low level of use by residents in Longford Town to access services and facilities:

- Only two train stations within the county at Longford Town and Edgeworthstown.
- Infrequent local bus services.
- Scheduling issues between transport modes.
- Longer bus journey times compared to car journeys.
- The accessibility of the train stations by walking and cycling is an issue.

**6.39** Travel times to key services and facilities in the town are detailed in **Table 6.4**. The national average journey times by car (61%), walking (58%) and cycling (71%) are less than 15 minutes **[See reference** 93**]**. As illustrated in **Table 6.4** journey times to key services and facilities by car and bike generally take less than 15 minutes, in line with the national average. However, access to many services and facilities in Longford Town by walking will generally take longer than the national average journey time.

Table 6.4: Travel times between	key services and facilities
---------------------------------	-----------------------------

From	То	Distance	Walking (travel time)	Cycling (travel time)	Car (travel time)	Public transport
Train/Bus Station	Main Street	600m	6 mins	2 mins	1 min	-
Axis Retail Centre	Main Street	2km	23 mins	9 mins	8 mins	-
Longford Business and Technology Park	Main Street	1.6km	20 mins	8 mins	5 mins	-
Royal Canal	Main Street	450m	6 mins	2 mins	3 mins	-
McEoin Park	Main Street	1.4km	18 mins	7 min	5 mins	-
Pearse Park GAA	Main Street	1.4km	17 mins	5 mins	4 mins	-
Longford Rugby Club	Main Street	1.6km	20 mins	7 mins	4 mins	-
Longford Slashers GAA	Main Street	1.9km	23 mins	6 mins	5 mins	-
Abbeycartron	Main Street	~1.3km	16 mins	5 mins	3 mins	-
Adrnacassa Ave	Main Street	~1.4km	17 mins	6 mins	6 mins	-
Cartronageeragh Business Park	Main Street	~2.1km	27 mins	7 mins	6 mins	-
Cloonbalt Wood	Main Street	~2.4km	30 mins	9 mins	5 mins	-
Longford	Athlone	~40km	-	-	45 mins	49 mins (bus)

From	То	Distance	Walking (travel time)	Cycling (travel time)	Car (travel time)	Public transport
Longford	Dublin (Connoll v	~120 km	-	-	1 hr 40 mins	1 hr 50 mins (train)
	Station)					2 hrs (bus)

**6.40** County Longford is also served by a network of greenways, blueways, peatways, cycle routes and walking trails. Existing blueways include scenic routes along the River Shannon and Royal Canal, connecting Longford with neighbouring counties. There are a number of greenways in the county as well as several Public Rights of Way, including The Mall Walk. The Royal Canal is classed both as a greenway and Public Right of Way.

**6.41** There are a number of recreational areas within Longford Town, including the Albert Reynolds Peace Park (the Mall) containing the Mall Walking Trail; the Leisure complex; the Royal Canal Greenway; County Longford Golf Club; the former Longford greyhound racing stadium; Pearse Park GAA stadium; Longford Rugby Club grounds, Tennis Club, bowling centre as well as other residential amenity areas and open spaces with the town.

### **Projected baseline information**

**6.42** Development pressures could lead to loss of some existing open space and sports/recreation facilities, whilst projected population increases are likely to increase demand for such facilities. Access to key services and facilities could become more challenging as the population in Longford continues to grow and age.

**6.43** There are several transport projects in the pipeline which will improve access to key services, facilities and opens spaces in Longford Town, most notably:

- N4/M4 Mullingar to Longford (Roosky) upgrade The portion of road which will be upgraded passes through the settlements of Edgeworthstown, Longford and Newtownforbes [See reference 94].
- The Royal Canal Way The 16.5km Cloondara Greenway forms part of the extended Royal Canal Quay which provides an off-road trackway between Longford to Killashee and along the Royal Canal towards Cloondara Harbour. This will provide a multi-purpose active transport route that connects to the ongoing improvements to the Royal Canal Way, which extends to Dublin.
- National Cycle Network Connecting Longford Town to Roscommon in the south-west and Sligo in the north.
- 'Longford Connected' and the 'Camlin Quarter Regeneration Project' aim to deliver urban realm improvements and improve the environmental quality, walkability and liveability of the town and enhance the existing townscape. The Camlin Quarter Regeneration Project includes Connolly Barracks, Church Street, Great Water Street, Little Water Street and the Albert Reynolds Peace Park.
- Interurban cycle and walking connections in Longford Town.

**6.44** The Longford Town LAP has the potential to have a positive effect on improving the health and wellbeing of the population of Longford by encouraging active travel choices; improving access to health and welfare services; and improving the provision of and access to open spaces.

### Affluence and deprivation

### **Current baseline information**

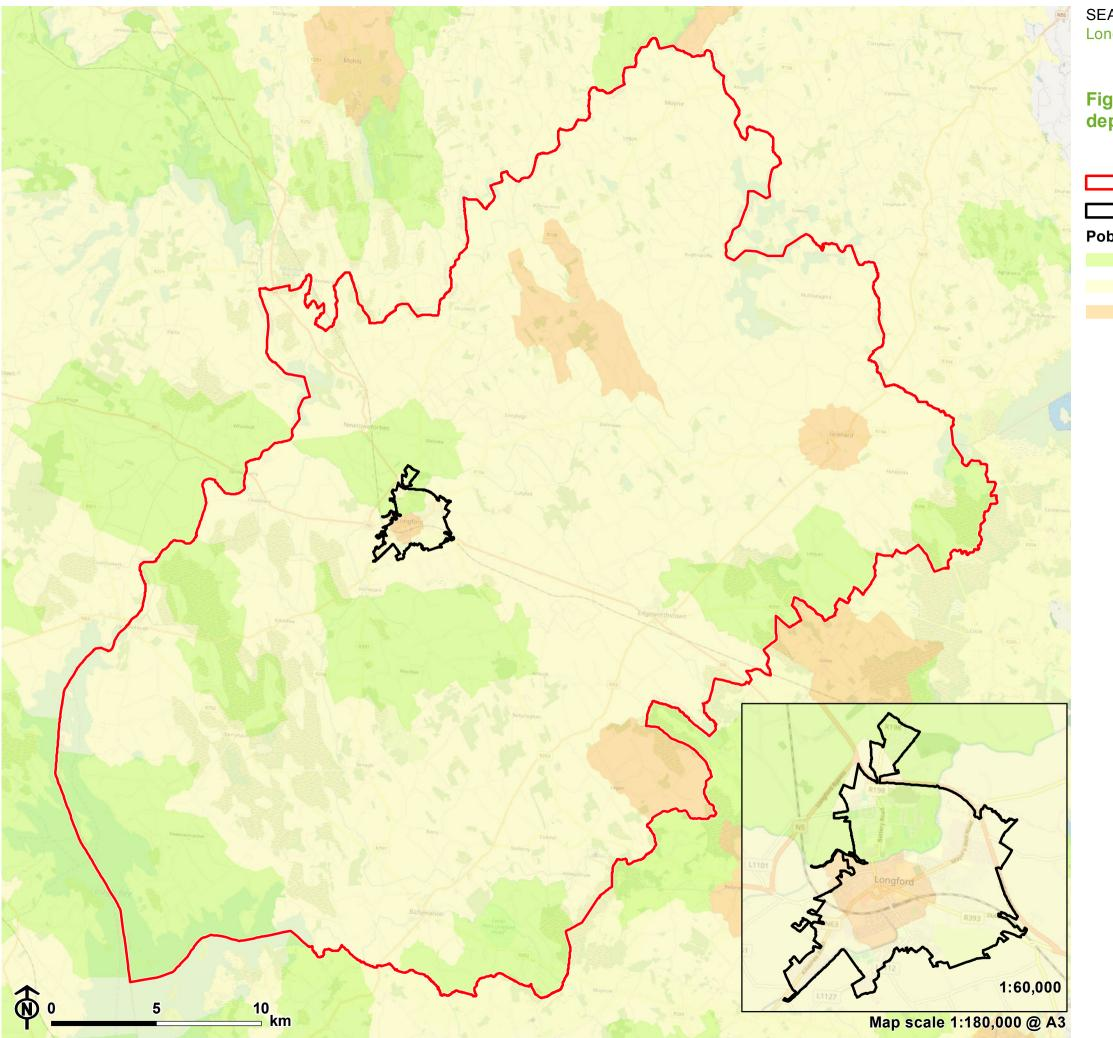
**6.45** The Pobal HP deprivation Index provides a method of measuring the relative affluence or disadvantage of a particular geographical area using data compiled from various censuses. It is a recognised resource for identifying

affluence and disadvantage, by providing local analysis of relevant metrics such as unemployment, educational attainment and population change.

**6.46** According to the Pobal HP Deprivation Index, County Longford is the eighth most deprived region in the country and generally experiences varied levels of deprivation (see **Figure 6.2**). Most areas in the county are categorised as 'marginally above average' or 'marginally below average'. However, the most disadvantaged and affluent areas are within Longford Town. Areas of the town described as 'affluent' are areas in the north of the town off Battery Road. McEoin Park in the south of Longford Town experiences the highest level of disadvantage, described as 'extremely disadvantaged'. The remaining town is considered 'marginally below average', 'disadvantaged' or 'very disadvantaged' [See reference 95].

### **Projected baseline information**

**6.47** The Longford County Development Plan supports the economic, social and physical regeneration of deprived areas in the county. Areas such as the Ardnacassa area, McEoin Park and other areas suffering from social and economic deprivation in the town are identified as areas which will be prioritised for regeneration in the Longford County Development Plan. Therefore, levels of deprivation may improve as a result of targeted regeneration plans for the town. Similarly, the Longford Town LAP seeks to improve active travel infrastructure throughout the town and to key employment and education locations, thus removing one of the barriers to future employment for many social groups.



CB:AHB EB:mcginley\_m LUC FIG6\_2\_PobalDeprivationIndex\_A3L 17/03/2023 Source: Longford CC, OSM, Haase, T. and Pratschke, J. (2017) The 2016 Pobal HP Deprivation Index, accessed at www.trutzhaase.eu

SEA of the Longford Town Local Area Plan Longford County Council



# Figure 6.4: Affluence and deprivation in Longford

Longford County Longford Town LAP Study Area Pobal HP Deprivation Index Marginally above average Marginally below average Disadvantaged



# Key environmental issues and likely evolution without the Longford Town LAP

**6.48** Longford has a young and growing population which will place additional demand on local services and facilities including housing, education, healthcare and childcare services. In line with national trends, the older population in Longford is projected to grow significantly, placing additional pressures on housing and social care services, as well as public transport services. Without the LAP, it is likely that services and facilities will still be delivered. However, it is less likely that these will be in appropriate locations, or of sufficient quality and quantity to keep pace with demand arising from new residential development. The LAP offers an opportunity to deliver these in a coherent, sustainable manner alongside development.

6.49 Longford Town will accommodate a substantial number of additional new homes over the County Development Plan period to 2027. Although Longford has a HNDA of less than 5%, anecdotally there appears to be a strong demand for affordable housing, based on the number of applications refused for social housing support indicating that there is a cohort of people needing housing support in the county. Longford's growing young population will create additional demand for larger family homes (the current demand is highest for two-bed homes and three-bed homes), while relatively low levels of income will need to be taken into account through the provision of affordable accommodation. There is a need to provide for housing to meet the needs of the aging population, such as Age Friendly Homes, adaptable dwellings and supported living. There is also a need for new accommodation to be developed that meets the needs of the whole community including members of the Travelling Community, and people with disabilities. Substantial spatial variation exists in housing deprivation across Longford Town. Longford currently has a high proportion of housing stock that is vacant (12.1%), significantly higher than the national average of 8%. The LAP offers the opportunity to facilitate and expedite the delivery of a variety of housing (size, tenures, design), including affordable housing and housing to meet the needs of an ageing population. The LAP also offers the opportunity to target residential development in areas where the barriers to housing are greatest.

**6.50** Based on 2016 Census data, 85.3% of Longford's population recorded that they were either in 'very good' or 'good' health which is lower than the national average of 87%. Longford Town recorded the highest number of people in Ireland who stated that their health was 'bad' or 'very bad' (2.9%) [See reference 96]. There is a strong correlation between people reporting poor health and less affluent areas [See reference 97]. The LAP has an important role to play in encouraging active lifestyles through the provision of sufficient quality open spaces/recreational resources and active travel routes. Without the LAP, the current negative trends may continue.

**6.51** High levels of car dependency amongst the population of Longford and HGV traffic travelling through the town contribute towards traffic congestion and a decline in air quality, particularly during peak commuter times. There is potential for the Longford Town LAP to reduce air and/or noise pollution by creating a safe and accessible active travel network, thereby improving the health and wellbeing of the population of Longford.

**6.52** The most densely populated areas in Longford Town are generally in the centre, south and eastern parts of the town. These areas tend to coincide with higher levels of relative deprivation and unemployment, along with lower levels of educational attainment. The Longford Town LAP provides an opportunity to help close the gap through spatial planning, particularly with a view to encouraging new development that will provide jobs, raise income levels, support education/skills/training, reduce crime, and remove barriers to housing and services.

**6.53** In the absence of the Longford Town LAP, the policies in the Longford County Development Plan would apply, however, without the LAP, these sustainability issues would be less well addressed, and the opportunities identified above may not be fully exploited.

# Corresponding Environmental Protection Objectives in the EPO Framework

- Environmental Protection Objective 2: Population and human health -Create a healthy living environment, encourage healthy lifestyles, enable people to stay independent, reduce inequalities, provide a suitable mix of new and affordable housing to meet identified needs of the whole community, and ensure adequate access to services and facilities for all.
  - Does the LAP provide the amount and mix (size, tenures) of homes to meet local needs over the plan period?
  - Will it increase the range and affordability of housing to support the growing population and for all social groups?
  - Will the LAP address the housing needs of older people, disabled people and vulnerable groups e.g., accessible and adaptable housing, extra care housing or sheltered housing?
  - Does the LAP reduce the quantity of vacant homes in the town?
  - Does the LAP reduce the need to travel by private car to access essential services, facilities and employment areas?
  - Does the LAP promote healthy lifestyles by encouraging and facilitating active travel, such as walking and cycling?
  - Does the LAP promote physical activity and outdoor recreation by maintaining, connecting and creating a range of accessible, new, high quality, multifunctional open spaces, green and blue infrastructure, recreation, play and sports facilities?
  - Does the LAP protect physical and mental health and wellbeing by preventing, avoiding and mitigating adverse health effects associated with air pollution, noise, vibration, odour, and contamination of land and water?

# Chapter 7 Climatic factors

Due to the potential for effects from the implementation of the Longford Town LAP to extend beyond the Longford Town boundary, a description of the baseline information relevant to both Longford Town and County is provided in the subsequent paragraphs in relation to 'climatic factors'.

As climate change affects most SEA topics, this chapter should be read in conjunction with the other SEA topic chapters.

### Climate change predictions

### **Current baseline information**

**7.1** Climate change presents a global risk, with a range of different impacts that are likely to be felt within Longford across numerous receptors. The Intergovernmental Panel on Climate Change (IPCC) special report on global warming outlines that, under emissions in line with current pledges under the Paris Agreement, **global warming is expected to surpass 1.5°C**, even if these pledges are supplemented with very challenging increases in the scale and ambition of mitigation after 2030. This increased action would need to achieve net zero CO<sub>2</sub> emissions in less than 15 years [See reference 98]. In light of IPCC work, the Government of Ireland declared a Climate Emergency in May 2019 [See reference 99]. In December 2019, the Cathaoirleach and Chief Executive of County Longford signed the Climate Action Charter, demonstrating Longford County Council's commitment to providing local leadership on climate action [See reference 100] and prepared a Climate Change Adaptation

Strategy **[See reference 101]**. The objectives of the Strategy of most relevance to the Longford Town LAP are to:

- Incorporate climate action awareness and response throughout council policy.
- Ensure / increase the resilience of infrastructural assets and inform investment decisions.
- Maintain the integrity of public infrastructure against negative climate change impacts and increase the design resilience of planned developments into the future.
- Promote a combined climate action response to infrastructure provision.
- Integrate climate action considerations into land use planning policy and influence positive behaviour.
- Manage the risk of flooding through a variety of responses and to mitigate the risk and impact of flooding.
- Provide for enhancement of the natural environment to work positively towards climate action, to promote effective biodiversity management and enhance protection of natural habitats and landscapes and protect heritage and cultural infrastructure.
- Support climate action initiatives in line with local economic and community plan (LECP) actions.
- Build capacity and resilience within communities.

**7.2** The Strategy outlines next steps including setting out short, medium and long-term actions to deliver the above objectives. Carbon neutrality and increasing Longford's resilience to climate change therefore needs to be fully woven into the Longford Town LAP and form a key part of the SEA.

**7.3** Ireland has experienced a general trend towards warmer average temperatures in recent years with temperatures increasing by 0.9°C during the period 1900 to 2019. Fifteen of the top twenty warmest years on record have occurred since 1990. In Ireland, 2019 was the ninth consecutive year with temperatures above normal. There has also been a significant reduction in

average annual levels of spring and summer rainfall with a substantial increase in the frequency of heavy precipitation events in winter and autumn [See reference 102].

**7.4** The following statistics, derived from the nearest Met Éireann weather station at Mullingar, approximately 43km from Longford Town, indicate that Longford, in line with the national trend, has also been experiencing increases in average daily temperatures and rainfall **[See reference 103]**:

- The mean <u>temperature</u> between 1960 and 1990 is recorded at 8.8°C and between 1979 and 2008 at 9.3°C (representing a <u>0.7°C increase</u> over the period 1960-2008).
- The average <u>rainfall</u> 1960-1990 was recorded as 934.3mm and 1979-2008 941.3mm (representing a <u>7mm increase</u> over the period 1960-2008).

7.5 Recent significant weather events in Longford include [See reference 104]:

- Extreme flooding events in 2009, 2011 and 2015 around Longford Town, Newtoncashel and Cloondara and threatened areas around Ballymahon and Lanesborough. Local spot flooding in rural areas was also a significant problem.
- Significant snow events in 2018 and severe winters in 2009/10 and 2010/11.
- Prolonged dry and hot spell in 2022 (warmest year on record), causing damage to transport infrastructure and increased woodland / peatland fires (similar dry spells recorded in 2018, 2006 and 1996).
- Storm events in years (e.g. Storm Ophelia in 2017) causing major disruption due to fallen trees and powerlines.

### **Projected baseline information**

**7.6** In general, climate change projections are indicating a greater chance of hotter, drier summers and warmer, wetter winters in Ireland. Ireland's climate is changing in line with global trends and by the middle of the century (2041-

2060), annual temperatures are projected to increase between 1-1.2°C and 1.3-1.6°C, depending on the emissions trajectory. Projections indicate a substantial increase in the frequency of heavy precipitation events in winter and autumn, an increase of approximately 20%. Sea levels and the number of intense storms are also projected to increase **[See reference 105]**. Climate change has the potential for diverse and wide-ranging impacts, as detailed overleaf.

#### **Risks**

- The number of incidents of food poisoning, heat stress and heat related deaths may increase in summer.
- Domestic energy use may increase during summer months as refrigeration and air conditioning demand increases.
- Wetter winters and more intense rainfall events throughout the year may result in a higher risk of flooding from rivers.
- More intense rainstorms may in some locations result in the amount of surface water runoff exceeding the capacity of drainage systems, consequently leading to more frequent and severe localised flash flooding.
- More frequent storms and floods may cause increased damage to property and infrastructure, resulting in significant economic costs.
- Periods of drought in summer could lead to soil shrinking and subsidence, causing damage to buildings and transport networks.
   Drought may also impact negatively on agriculture, industry and biodiversity.
- Warmer and drier summers are likely to affect the quantity and quality of water supply, which will need careful management.
- The changing climate will impact on the behaviour and distribution of species and may encourage the spread of invasive species.

#### **Opportunities**

- Milder winters should reduce the costs of heating homes and other buildings, helping to alleviate fuel poverty and reducing the number of winter deaths from cold.
- Domestic energy use may decrease in winter due to higher temperatures.
- Warmer and drier summers may benefit the recreation and tourism economy.
- Ireland's agriculture and forestry may be able to increase production with warmer weather and longer growing seasons.

### Greenhouse gas emissions

### **Current baseline information**

**7.7** Longford County Council identified Longford Town as a decarbonisation zone, in line with Action 165 of the Climate Action Plan 2019, which requires every local authority to identify a pilot decarbonisation zone to test the scale and scope of decarbonising society and the economy [See reference 106].

**7.8** Ireland's Climate Action Plan 2023 **[See reference 107]** sets out decisive action to reduce overall greenhouse gas (GHG) emissions and to put Ireland on a more sustainable path. The rate of emissions reductions in Ireland was modest until 2008 and since 2011 emissions have trended upwards again, with an overall peak in 2018 (60.9 million tonnes of carbon dioxide equivalent (MT CO<sub>2</sub>eq). GHG emissions are failing to fall consistently each year. In 2021, Ireland's provisional GHG emissions are estimated to be 61.53MT CO<sub>2</sub>eq which is 4.7% higher than emissions in 2020, likely due to some sectors recovering from the COVID-19 pandemic, and higher than the 2018 figure of 60.9MT CO<sub>2</sub>eq **[See reference** 108]. Agriculture is the largest source of emissions in

#### Chapter 7 Climatic factors

Ireland, representing 33.3% of the nation's total emissions in 2021. The transport (15.7%) and energy (primarily power generation) (14.4%) sectors represent the second and third largest share of emissions. The transport sector has been the fastest growing sector of GHG emissions over the past three decades, with a 112% increase between 1990 and 2021. Despite the impacts of COVID-19, GHG emissions in Ireland only decreased 3.6% in 2020. However, 2021 saw GHG emissions rise again by 4.7% as some sectors recovered.

### **Projected baseline information**

**7.9** Ireland is committed to reaching a legally binding target of net-zero emissions no later than 2050, and a reduction of 51% (compared to 2018 levels) by 2030 under the Climate Action and Low Carbon Development (Amendment) Act 2021 [See reference 109]. The latest EPA GHG projections [See reference 110] show that currently implemented measures will achieve a reduction of 10% on 2025 levels by 2030, significantly short of the 30% reduction target. GHG emissions are failing to fall consistently each year with the provisional 2021 figure higher than the previous year and higher than the 2018 peak figure (since 2011). GHG emissions in Longford are likely to follow the national trend, although the implementation of the Longford Town LAP is likely to have a positive effect by creating a compact and sustainable town that reduces the need to travel by car to access services and facilities thus lowering transport emissions.

# Road travel and associated energy consumption

### **Current baseline information**

**1.3** Longford is well served by transport links in the form of the Dublin to Sligo rail line, and several strategic roads which traverse the county, including the N4 and N5, both of which are components of the Trans-European Transport

#### Chapter 7 Climatic factors

Networks (TEN-T) Comprehensive Network. The most recently available census data, the 2016 Census, shows that there is a high proportion of residents in County Longford commuting to other areas for work, averaging commuting distances of approximately 20km. Conversely, Longford Town experiences a high level of inbound commuters. The majority of commuting trips are by car at 61% and 70% in the county and town, respectively. The number of commuting trips by car nationally is 66%, which demonstrates the above average level of car dependency in Longford Town [See reference 111]. The 2022 Census results will not be available until April 2023, and it is likely that COVID-19 has significantly impacted commuter numbers in recent years.

**7.10** According to the Energy in Ireland 2021 Report **[See reference 112]**, the significant restrictions on personal mobility during 2020 had a direct effect on transport energy use, especially on private car use. However, private car energy use still dominates and accounts for 42% of transport energy use in 2020. Transport energy use remains dominated by fossil fuels, which accounted for over 95% of transport energy use in 2020.

**1.4** Renewable energy made up just 4.5% of transport energy use in 2020, up from 3.6% in 2019, however, electricity remains a very small share of transport energy use at just 0.2% in 2020. There continues to be a clear shift from petrol to diesel private cars, and in 2020, petrol accounted for 28% and diesel for 72% of all private cars.

7.11 An independent report commissioned by the Society of the Irish Motor Industry identified that there are currently 1,900 electric vehicle (EV) charging points in the country across 800 sites, of which there are 19 in County Longford [See reference 113]. There are five electric charging points in Longford Town at Market Square, Bridge Street, Richmond Street, Camlin Service Station, Dublin Road and Irish Rail, Earl Street. A report issued by the Northern and Western Regional Assembly in 2022 highlights that Longford is one of the counties with the lowest number of EV charging points in Ireland, with only Leitrim having fewer EV charging points [See reference 114].

### **Projected baseline information**

**7.12** The majority of commuting trips in the county and town are by private car and this trend is likely to continue without significant intervention.

**7.13** In terms of transport energy use, there has been very little decarbonisation of the transport fuel mix to date, with transport  $CO_2$  emissions remaining tightly coupled to energy use which is dominated by fossil fuels and accounted for over 95% of transport energy use in 2020. In 2019, transport  $CO_2$  emissions were the same as they had been in 2005. If this trend continues, Ireland will miss its target to reduce greenhouse gas emissions by 51% by 2030 and reach net-zero no later than 2050.

**7.14** Ireland proposes to have 1 million electric vehicles on the road by 2030, which will require 100,000 public chargers. As stated above, there are 1,900 charging points currently which falls far short of the number needed to support the increase in electric vehicles. Without targeted intervention, Longford will remain as one of the lowest counties for EV infrastructure which will adversely affect the take-up of electric vehicles in the county, resulting in a continued reliance on petrol and diesel vehicles.

### Flooding and heat events

### **Current baseline information**

**7.15** Flood risk in the county is implicitly linked to climate change considering the changes predicted in weather patterns which could lead to more frequent flooding in Longford. Longford is affected by flooding from several sources: fluvial, surface water, ordinary watercourses, sewer and groundwater. Flooding has been an issue in the county over recent years, with extreme flooding events in 2009, 2011 and 2015 around Longford Town, Newtoncashel and Cloondara

and threatened areas around Ballymahon and Lanesborough. Local spot flooding in rural areas was also a significant problem [See reference 115].

**7.16** Longford Town has a history of flooding as the town is drained by the River Camlin and a number of tributaries. Significant areas of flood risk are identified along the River Camlin and downstream to the west of the town where there are various areas of raised ground. There are existing flooding issues with the Dublin-Sligo rail line immediately west of Longford Town which are likely to be exacerbated by increased rainfall **[See reference 116]**.

**7.17** Longford has experienced several prolonged hot and dry spells, particularly in the summers of 2022 (hottest on record), 2018, 2006 and 1996, which caused damage to buildings, transport infrastructure and increased woodland and peatland fires. The warmer and drier summers also affected the quantity and quality of water supply, negatively impacting agriculture, industry and biodiversity. Flooding and extreme heat events also negatively impacted more vulnerable members of the county, including young children, older people, people with health issues, people with physical mobility issues, etc.

### **Projected baseline information**

**7.18** As outlined in the 'Climate change predictions' section of this chapter, the climate in Longford is changing, resulting in an increase in prolonged dry spells, intense rainfall events and more frequent storms and floods, leading to adverse effects on people's health and wellbeing and increased damage to property and infrastructure resulting in significant economic costs.

# Key environmental issues and likely evolution without the Longford Town LAP

**7.19** There is a need to significantly reduce Longford's greenhouse gas emissions to help meet international and national greenhouse gas reduction targets. The effects of climate change in Longford are likely to result in extreme weather events (e.g., intense rainfall and flooding, prolonged high temperatures and drought) becoming more common and more intense. Climate change is therefore likely to affect habitats and species and how people live, work and play. In the absence of the Longford Town LAP, the actions outlined in the Climate Change Adaptation Strategy and the policies of the Longford County Development Plan will apply which seek to respond to the Climate Emergency by reducing energy demand and greenhouse gas emissions; improving energy efficiency of buildings; maintaining and enhancing green infrastructure; and supporting low carbon and renewable energy generation (Climate Change policies CPO3.1 -CPO3.19).

**7.20** The Longford Town LAP provides an opportunity to adapt and mitigate climatic factors by promoting sustainable development, for example by locating development in sustainable locations that would not be significantly impacted by flooding (or likely to increase flooding elsewhere) and ensuring it is designed to be flood resilient; reducing the need to travel by private car; creating and enhancing green and blue infrastructure networks; incorporating Sustainable urban Drainage Systems (SuDS) as part of new developments; identifying suitable locations for new public EV charging infrastructure; promoting low carbon design and energy efficiency of new developments; and promoting the use of renewable or low carbon energy sources in new developments.

# Corresponding Environmental Protection Objectives in the EPO Framework

- Environmental Protection Objective 3: Energy and climate change mitigation - Minimise greenhouse gas emissions and encourage energy efficiency and the transition to renewable / low carbon energy sources in new developments.
  - Does the LAP minimise energy consumption and greenhouse gas emissions from transport, domestic, commercial and industrial sources?
  - Does the LAP promote energy efficiency by encouraging the use of energy efficient buildings and the use of renewable or low carbon energy sources in development?
  - Does the LAP encourage the provision of renewable energy infrastructure in appropriate locations?
  - Does the LAP encourage the use of sustainable construction methods and materials in development, with a focus on reducing the embodied carbon in new buildings and infrastructure?
- Environmental Protection Objective 4: Flood risk and climate change adaptation - Reduce the risk and effects of flooding, both now and in the future.
  - Does the LAP seek to build resilience and adapt to the impacts of climate change such as flood, drought, overheating and extreme weather events particularly on groups more vulnerable to the effects of climate change?
  - Does the LAP direct development away from areas at highest risk of flooding and avoid inappropriate development in areas at risk of flooding, taking into account the effects of climate change and mitigate residual risks without increasing flood risk elsewhere?
  - Does the LAP promote the use of SuDS, where appropriate?

- Does the LAP encourage the creation, management and enhancement of a coherent green and blue infrastructure (GBI) network?
- Does the LAP identify, allocate and safeguard open space for flood storage, where appropriate?
- Does the LAP seek to manage current and future flood risks to the historic environment?

# Chapter 8 Air

### **Baseline information**

Due to the potential for effects from the implementation of the Longford Town LAP to extend beyond the Longford Town boundary, a description of the baseline information relevant to both Longford Town and County is provided in the subsequent paragraphs in relation to 'air'.

### Current baseline information

**1.5** Emissions from home heating, agriculture, transport and energy generation all contribute to poorer air quality throughout the year. By European standards, Ireland's ambient air quality is relatively good and ambient air quality limit values are respected. The EPA's Air Quality in Ireland 2021 Report **[See reference 117]** found that there were no exceedances of air pollutants above the EU annual limit values. However, the pollutants of most concern are those whose main source is traffic (particulate matter (PM) and nitrogen dioxide (NO<sub>2</sub>). These pollutants exceed the World Health Organisation's (WHO) Air Quality Guidelines (AQGs) for health and in 2021 Ireland did not meet the WHO AQGs for heath. The health implications associated with poor air quality are outlined in **Chapter 6: Population and human health.** 

**1.6** In addition to their potential negative effects on human health, emissions of NO<sub>2</sub> and PM can affect ecosystems. It is likely that the strongest effect of emissions of nitrogen oxides across Ireland is through their contribution to total nitrogen deposition. All plants need nitrogen to grow but if too much nitrogen is present, it becomes a pollutant and can result in biodiversity change. Nitrogen

deposition can also increase the risk from abiotic factors (e.g. drought and frost) or cause acidification of soils. As well as these effects of nitrogen deposition, direct effects can occur on habitats and species where there is high exposure (e.g. habitats adjacent to national roads, and habitats in and around urban centres). Particulates (i.e. PM<sub>10</sub>, PM<sub>2.5</sub>) are essentially dust emissions that can settle on vegetation and affect animal respiration.

1.7 Longford Town was designated as a smokeless fuel zone as of 1<sup>st</sup>
September 2020, where the marketing, sale, distribution and burning of specified fuels is prohibited [See reference 118]. From October 2022, the Solid Fuel Regulations 2022 [See reference 119] apply nationwide which restricts the commercial sale of smoky fuels, including smoky coal, turf and wet wood, aiming to prevent harmful pollution from domestic burning of solid fuels. However, people with turbary rights will be unaffected by these regulations and will be able to continue to use turf as a source of fuel for domestic purposes.

**1.8** County Longford currently enjoys a high air quality standard, with the Air Quality Index for Health (AQIH) rating air quality in the county as 'Good'. However, increased vehicle usage, burning of fossil fuels including peat for domestic purposes, and emissions from industry and agricultural practices are a threat to air quality in the county. The closure of the peat-generated ESB power station at Lanesborough at the end of 2020 has had a significant positive effect in terms of reducing air pollution in the county. The most pronounced areas in relation to air pollution are built-up urban areas and major transport routes, including along the Dublin to Sligo rail line and the four national roads (N4, N5, N55 and N63). The air quality index for Longford Town is calculated on an hourly basis. The monitoring site is located on the Dublin Road, less than a mile from Longford Town Centre. The AQIH rating for air quality in the town is 'Good'. However, there is a decline in air quality during peak commuter times and in the winter (from emissions from fires and stoves) [See reference 120]. In December 2022, freezing weather conditions saw a significant spike in air pollution with the monitoring site on Dublin Road recording the highest level of air pollution in the country [See reference 121]. Further details on the transport network are detailed in Chapter 13: Material assets.

Chapter 8 Air

### Projected baseline information

**1.9** The introduction of the Solid Fuel Regulations 2022 is likely to reduce air pollution from domestic burning of solid fuels, however, the extent of the positive effect is limited as people with turbary rights are able to continue to burn turf as a source of fuel for domestic purposes.

**1.10** There is a direct relationship between air quality levels and traffic growth. The predicted growth of Longford's population as outlined in the Longford County Development Plan **[See reference 122]** will inevitably result in an increase in road-based traffic and congestion which will adversely affect the air quality in the county, particularly in Longford Town. Conversely, increasing the provision of active travel routes and electric vehicle charging infrastructure in Longford is likely to reduce transport-related emissions.

**1.11** There are likely to be lasting changes to people's travel habits as a result of the COVID-19 pandemic, as well as improvements in technology and infrastructure. Evidence suggests that office-based staff are working remotely/at home more often thereby reducing the need to travel to offices and transport-related emissions [See reference 123].

**1.12** There is a possibility that air quality may worsen in the long-term as a result of climate change, due to a greater likelihood of prolonged periods of still, dry days, and to-date this relationship has been difficult to predict.

**1.13** Overall, future changes in air quality are difficult to predict.

# Key environmental issues and likely evolution without the Longford Town LAP

**1.14** In the absence of the Longford Town LAP, the legally binding ceilings for emissions of air pollutants would continue to apply set by the EU Air Quality Directive [See reference 124], as well as the policies in the Longford County Development Plan which support the preservation of 'best ambient air quality' in the county, the promotion of alternative and sustainable transport methods to maintain good air quality, and the retention and planting of green infrastructure as a means of air purification and filtering (Air Quality policies CPO12.104 - CPO12.108). Additionally, Longford Town's status as a smokeless fuel town and decarbonisation area would continue to apply.

**1.15** However, the Longford Town LAP provides an opportunity to improve air quality in the town by:

- locating development sustainably i.e. with good access to services and sustainable transport modes which will reduce the need to travel by petrol/diesel vehicles;
- developing an accessible and inclusive transport network in the town that supports a modal shift from private car use to public transport and active travel;
- supporting the uptake of electric vehicles and e-bikes in preference to petrol/diesel vehicles through the provision of electric vehicle charging infrastructure; and
- developing and enhancing green infrastructure, particularly along major roads.

# Corresponding Environmental Protection Objectives in the EPO Framework

- Environmental Protection Objective 5: Air Improve air quality by reducing emissions and concentrations of harmful atmospheric pollutants and avoiding their emission.
  - Does the LAP improve air quality by minimising pollutant emissions from all sources?
  - Does the LAP reduce the need to travel by petrol or diesel vehicles?
  - Does the LAP encourage a modal shift to sustainable modes of transport by supporting maintenance and expansion of public and active transport networks?
  - Does the LAP support the provision of facilities for electric vehicle charging?

# Chapter 9 Soil

### **Baseline information**

Due to the potential for effects from the implementation of the Longford Town LAP to extend beyond the Longford Town boundary, a description of the baseline information relevant to both Longford Town and County is provided in the subsequent paragraphs in relation to 'soil'.

### Geology, soils and previously developed land

#### **Current baseline information**

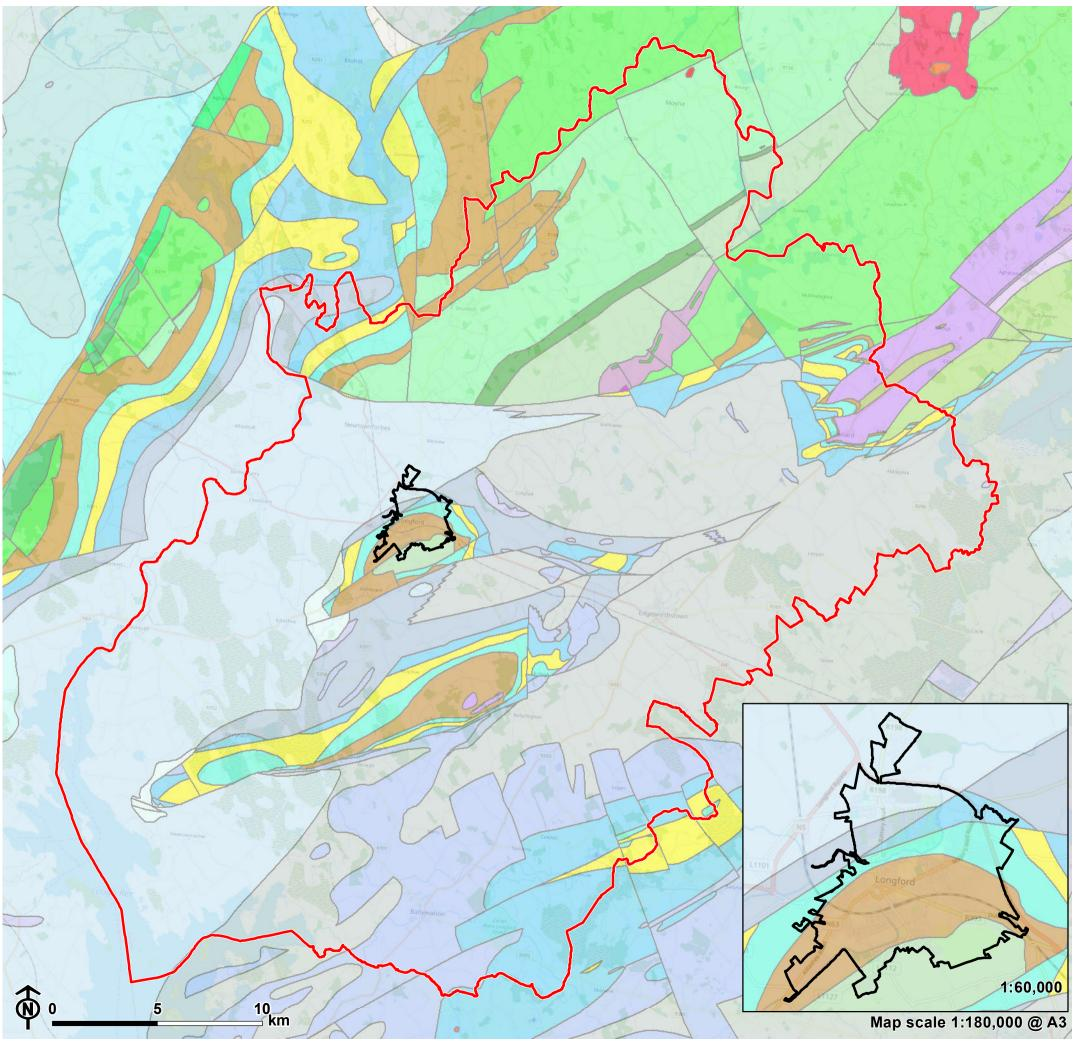
**9.1** County Longford has a range of Geological Sites, many of which fall within existing pNHAs and SACs where ecological interest is founded upon the underlying geodiversity. The north of the county has some of the oldest rock comprising sandstones and shales from the Ordoviian period. Most of the remaining bedrock geology of the county, including Longford Town, comprises limestone, as illustrated in **Figure 9.1**. There are 15 Geological Sites in County Longford with a concentration of these in the north-east and south-east parts of the county and there is one Geological Site within Longford Town, St Mel's Cathedral (see **Figure 9.2**). St. Mel's Cathedral is a landmark building in Longford Town for its excellent display of rock used as building material, both in the original edifice and in its restoration following a fire in 2009.

**9.2 Figure 9.3** illustrates the main types of landcover. According to the CORINE land cover data, the most dominant land cover types in the county are pastures

[See reference 125] and peatbogs. Luvisols soils [See reference 126] and peat-based soils are the two most dominant soil types in the county. However, the majority of Longford Town comprises 'continuous urban fabric', which is assigned to areas that have greater than 80% of land surface covered by impermeable features such as buildings, roads, etc [See reference 127].

**9.3** There are currently 35 sites listed on the Derelict Sites Register in Longford Town, the largest of which is on Little Water Street, and two sites listed on the Vacant Sites Register at Little Water Street and Richmond Street (see **Figure 9.4**).

**9.4** There are several notable construction projects that are either planned, programmed or underway in Longford, which will require significant amounts of mineral resources in the future, including the N4/M4 Mullingar to Longford (Roosky) Upgrade which will pass Longford Town and the Royal Canal Way.



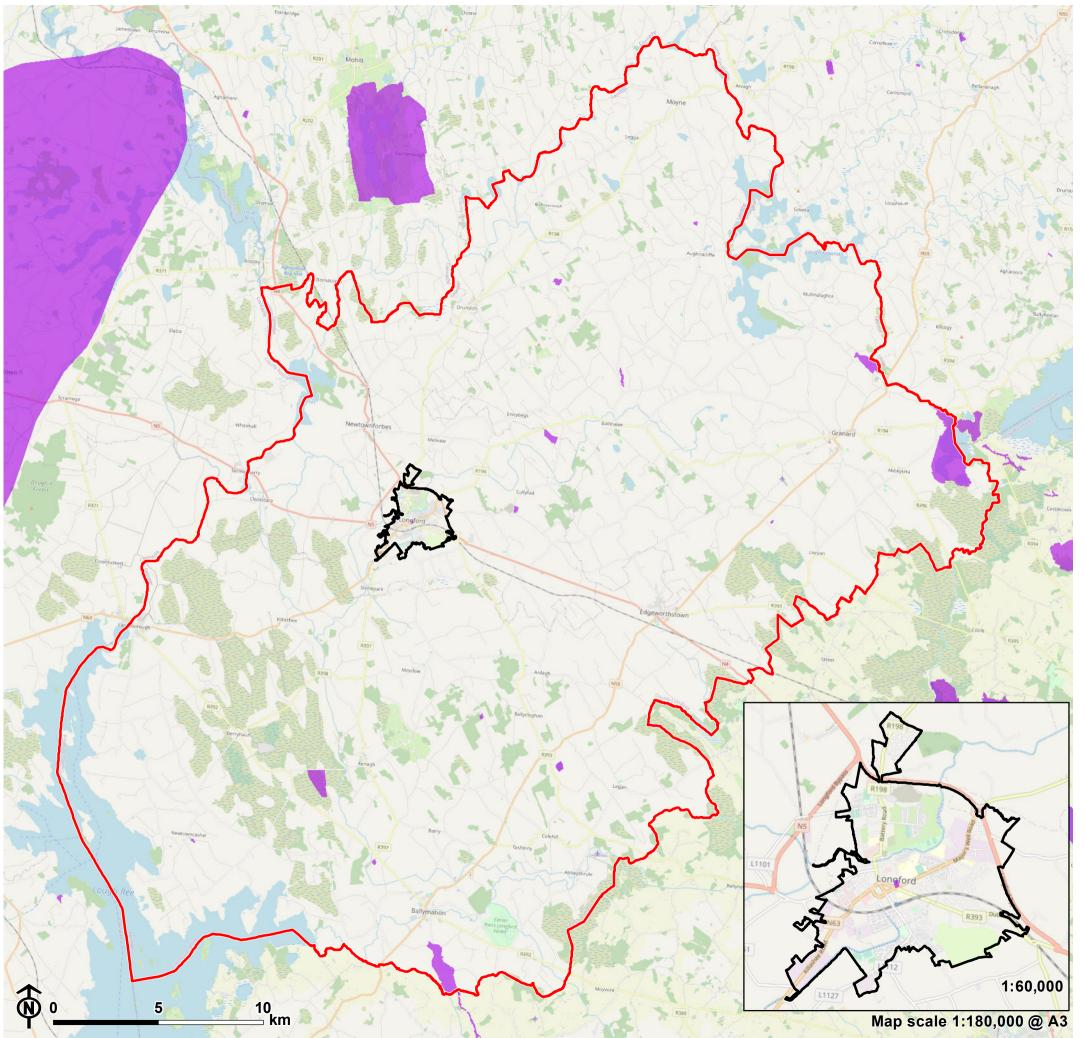
CB:AHB EB:mcginley\_m LUC FIG9\_1\_BedrockGeology\_A3L 09/03/2023 Source: Longford CC, GSI, OSM



#### Figure 9.1: Bedrock Geology

Longford County Longford Town LAP Study Area **Bedrock Geology** Aghaward Formation Aghamore Formation Arva Granodiorite Derravaragh Cherts Meath Formation Moathill Formation Basal Clastics (Rinn Point Limestone Formation) **Ballysteen Formation** Ballymore Limestone Formation Cooldaragh Formation Croghan Limestone Formation <sup>]</sup> Dolomite (Dartry Limestone Formation) Fearnaght Formation Lucan Formation Navan Beds Oakport Limestone Formation Argillaceous Limestones Visean Limestones (undifferentiated) Dolomitised limestones (Visean Limestones) Waulsortian Limestones Corn Hill Formation Glen Lodge Formation Crossdoney Granite Kilnaleck Shale Formation Lackan Formation Vent Aglomerate Monzogranite (Crossdoney Granite) Mudbank Limestone Red shale (Finnalaghta Formation) Volcanics Carrickateane Formation Finnalaghta Formation Coronea Formation Red Island Formation Pollareagh Member (Slieve Glah Formation) Lough Avaghon Formation Cootehill Member (Lough Avaghon Formation) Slieve Glah Formation





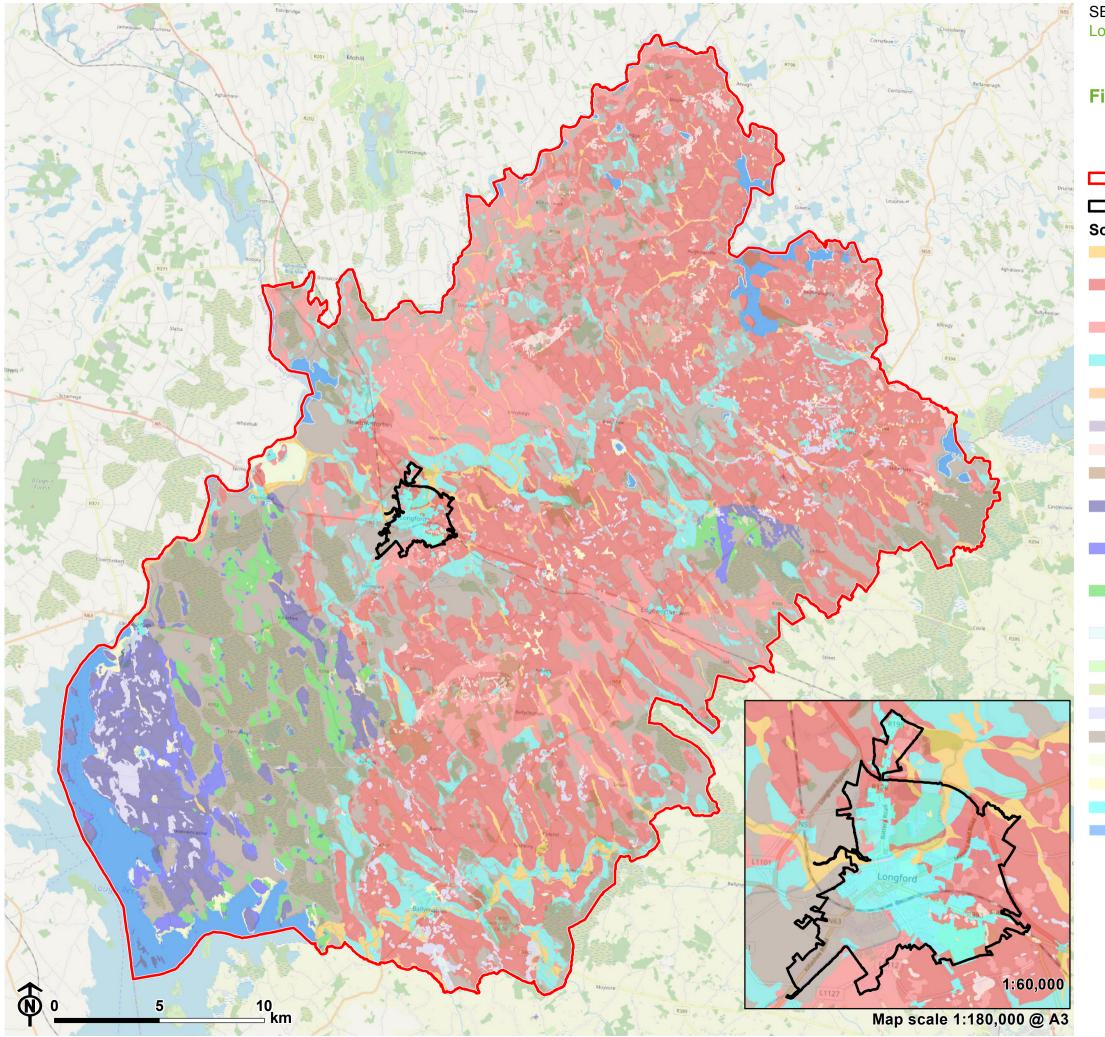
CB:AHB EB:mcginley\_m LUC FIG9\_2\_GeologySites\_A3L 22/03/2023 Source: Longford CC, GSI, OSM



#### Figure 9.2: Geological Sites

- Longford County
- Longford Town LAP Study Area
  - Geological Heritage Site





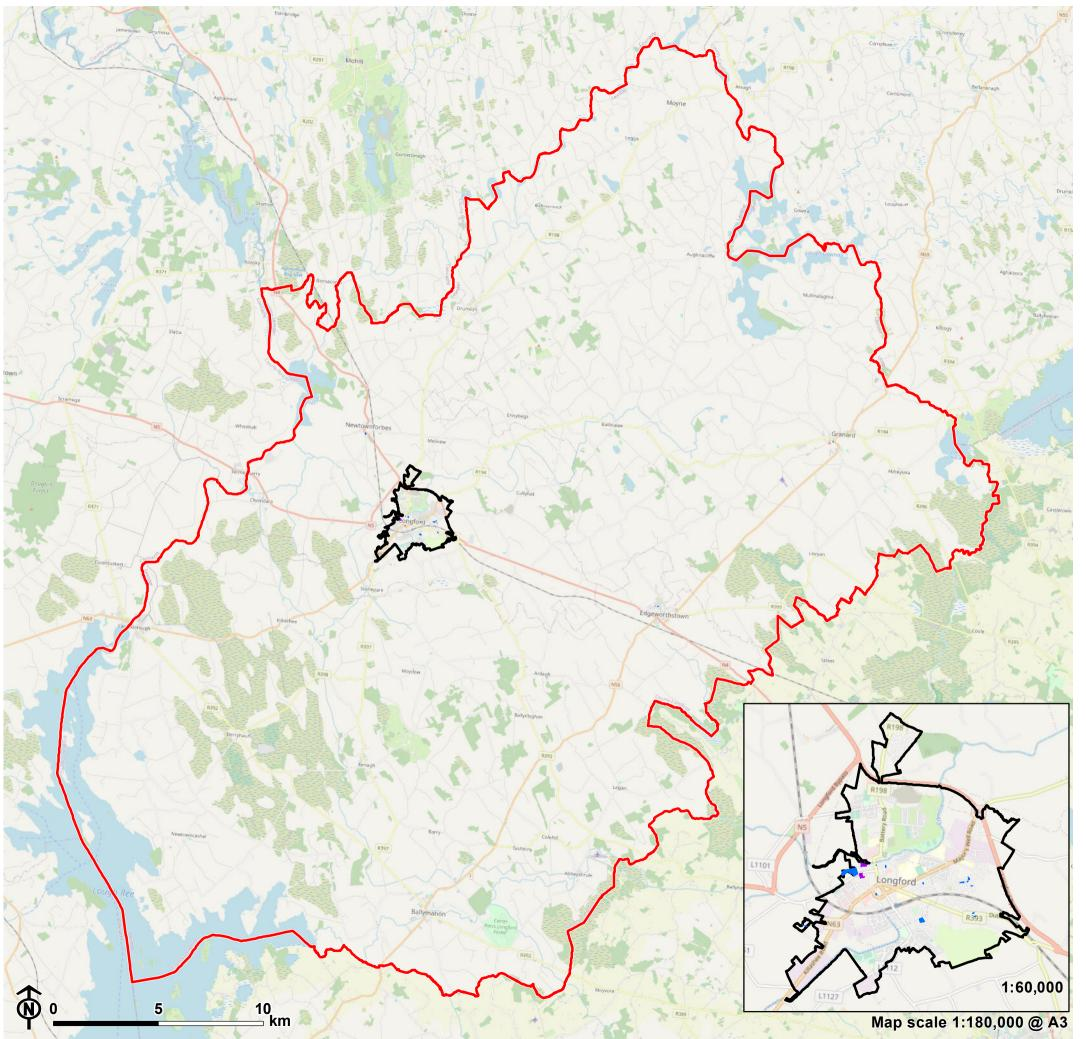
CB:AHB EB:mcginley\_m LUC FIG9\_3\_SoilType\_A3L 18/04/2023 Source: Longford CC, GSI, OSM



#### Figure 9.3: Soil Type

Longford County Longford Town LAP Study Area Soil Type AlluvMIN - Mineral alluvium AminDW - Acid Brown Earths / Brown Podzolics AminPD - Surface water Gleys / Ground water **Gleys** Acidic AminPDPT - Peaty Gleys Acidic AminSP - Surface water Gleys / Ground water **Gleys Shallow** AminSRPT - Podzols Peaty AminSW - Lithosols / Regosols BktPt - Blanket peat BminDW - Grey Brown Podzolics / Brown Earths Basic BminPD - Surface water Gleys / Ground water Gleys Basic BminPDPT - Peaty Gleys Basic Parent Materials Basic BminSP - Surface water Gleys / Ground water **Gleys Shallow BminSPPT - Peaty Gleys Shallow BminSRPT** - Lithosols Peats BminSW - Renzinas / Lithosols Cut - Raised Bog cutaway/cutover FenPT - Fen peat Lac Made Water





CB:AHB EB:mcginley\_m LUC FIG9\_4\_VacantDerelictSites\_A3L1 22/03/2023 Source: Longford CC, GSI, OSM



#### **Figure 9.4: Vacant and Derelict** Sites

Longford County Longford Town LAP Study Area Derelict Sites Vacant Sites



### **Projected baseline information**

**9.5** The Longford County Development Plan **[See reference** 128] promotes urban 'compact growth' regeneration of Longford Town. It seeks to bring redundant, underutilised and derelict land and buildings back into active use in preference to the continued sprawl of urban development into the countryside. This will reduce the need for greenfield development; support the urban fabric; and re use existing resources. This approach will have a significant positive effect on protecting valuable soil resources in the future.

**9.6** New development, recreational and environmental pressures, such as extreme weather and flooding, present the greatest risk to Geological Sites.

**9.7** Soils in Ireland have degraded significantly over the last two decades due to erosion by wind and rail, compaction of soil from new development, organic matter decline, and climate change. These trends are likely to continue.

### Key environmental issues and likely evolution without the Longford Town LAP

**9.8** There are several vacant sites in Longford, however, the extent of infill / brownfield land and vacant and derelict buildings is likely to be reduced in the future as the regeneration of Longford Town progresses. The town contains one proposed Geological Site, St. Mel's Cathedral, which should not be lost or compromised as new development occurs. There are several notable construction projects that are either planned, programmed or underway in Longford, which will require significant amounts of mineral resources in the future, including the N4/M4 Mullingar to Longford (Roosky) Upgrade which will pass Longford Town and the Royal Canal Way.

**9.9** In the absence of the Longford Town LAP, the policies in the Longford County Development Plan would apply. These support the protection of Geological Sites, the reuse of brownfield land, the remediation of contaminated land, and the protection of high-quality agricultural soils (Soil Protection policies CP012.115-CP012.124). However, the Longford Town LAP provides an opportunity to ensure that development is located and designed to take into account the sensitivities of the soil environment and geological sites of value. Furthermore, the Longford Town LAP has the opportunity to support the regeneration of Longford Town's infill/brownfield land through regeneration of particular sites.

### Corresponding Environmental Protection Objectives in the EPO Framework

- Environmental Protection Objective 6: Soil Conserve and enhance Longford's soil resources and geological sites.
  - Does the LAP help to maintain Longford's soil resources by directing new development to brownfield / previously developed land in preference to greenfield land, where appropriate?
  - Does the LAP avoid the loss of best and most versatile agricultural land?
  - Does the LAP conserve designated and undesignated geological assets?

# Chapter 10 Water

### **Baseline information**

Due to the potential for effects from the implementation of the Longford Town LAP to extend beyond the Longford Town boundary, a description of the baseline information relevant to both Longford Town and County is provided in the subsequent paragraphs in relation to 'water'.

### Current baseline information

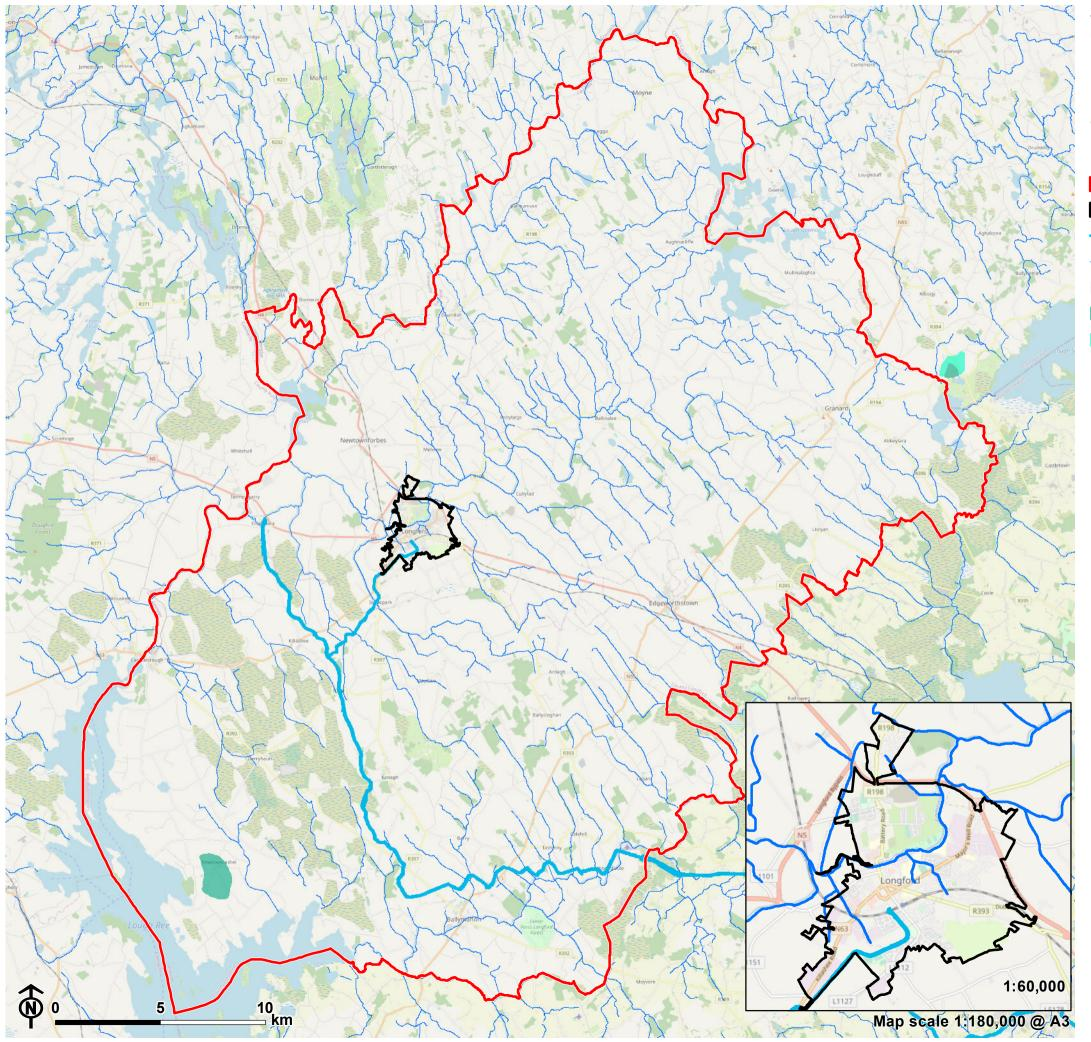
**10.1** The River Shannon forms the western boundary of County Longford, running through Lough Forbes in the west and Lough Ree in the south, which forms much of the county's southern boundary. In the north, Lough Gowna and Lough Gahmna sit on the border with County Cavan. Lough Kinale and Derragh Lough is located in the north east of the county and River Inny marks much of the eastern boundary of the county. Within County Longford, the River Camlin rises near Granard and flows through Clonbroney, Ballinalee, Killoe and Longford Town before its two distributaries enter the River Shannon. The Royal Canal is a 145km canal linking Dublin and the River Shannon at Cloondara in the west. A spur of the Royal Canal originates in Longford Town, exiting south out of the town (see **Figure 10.1**).

**10.2** The EU Water Framework Directive (WFD) sets out the protection and enhancement of the country's water sources and aims to improve water quality. County Longford is primarily located within the Shannon (International) River Basin District (RBD), with a small portion in the north of the county draining to the North Western RBD. RBDs are further identified by 'catchments' and 'subcatchments'. County Longford covers a number of river catchments:

- Erne (catchment code 36);
- Upper Shannon (code 26C);
- Upper Shannon (code 26E);
- Upper Shannon (code 26F).

**10.3** In 2022, the EPA published a report 'Water Quality in Ireland 2016-2021' **[See reference 129]** which provides an assessment of the ecological health of Ireland's water resources. The assessment found that there has been an overall decline in surface water quality, including in Ireland's rivers and lakes, since the previous assessment in 2013-2018. Ireland's Third Cycle Draft River Basin Management Plan (RBMP) 2022-2027 **[See reference 130]** outlines measures required to improve water quality and achieve a 'good' ecological status by 2027. Within County Longford, the RBMP has identified two 'Areas Prioritised for Action' for improvement in water quality, namely Lough Forbes and the River Camlin which runs through the north of Longford Town from east to west. Excessive amounts of nutrients and total ammonia are the main issues that are causing the River Camlin to fail in its achievement of WFD objectives. These nutrients are mainly from urban wastewater diffuse pollution, industry and agricultural lands in the catchment **[See reference 131]**.

**10.4** Source Protection Areas are defined around large and public potable groundwater abstraction sites. These provide additional protection by constraining the proximity of an activity that can impact the quality of drinking water. **Figure 10.1** illustrates the Source Protection Areas and main watercourses within Longford.



CB:AHB EB:mcginley\_m LUC FIG10\_1\_Hydrology\_A3L 23/03/2023 Source: Longford CC, OSM, EPA, GSI

SEA of the Longford Town Local Area Plan Longford County Council



#### Figure 10.1: Watercourses and **Source Protection Zones**

- Longford County
- Longford Town LAP Study Area
  - Canal
  - River

#### Public Supply Source Protection Areas

- Inner Protection Area
  - **Outer Protection Area**



Chapter 10 Water

## Projected baseline information

**10.5** Under predicted climate change scenarios, more frequent drought conditions are expected in Ireland, along with increased demand on water resources. Future developments will create additional demand for water abstraction from surface and groundwater sources in Longford.

**10.6** Water guality in Ireland's rivers and lakes is continuing to decline, with Ireland's surface water quality poorer now than in the previous assessment period 2013-2018. This trajectory is likely to continue without the implementation of the measures outlined in the Draft River Basin Management Plan (RBMP) 2022-2027 [See reference 132]. Similarly, without targeted intervention, it is likely that water quality in the River Camlin will continue to deteriorate. However, the Agricultural Sustainability Support and Advisory Programme (ASSAP) advisors are currently working with the Council, landowners and other stakeholders to develop actions to improve the water quality of the river [See reference 133]. It is predicted that through the implementation of these actions the river's water quality will improve in line with WFD objectives. However, water quality is influenced by a wide range of internal and external factors including climate change, geology and soils, population change and pollution from human activities such as industry and agricultural practices. Future development, particularly in areas close to water bodies, may present a challenge in improving water quality.

# Key environmental issues and likely evolution without the Longford Town LAP

**10.7** The River Camlin is failing to meet the WFD objective of 'good' ecological and chemical status. Without the Longford Town LAP, it is possible that new developments could be located in areas that could lead to further water quality issues and risks to the natural environment. The water environment has the

potential to be both directly and indirectly affected by the Longford Town LAP, with development potentially contributing to the pollution of nearby watercourses and groundwater and adversely affecting drainage of surface water. However, existing safeguards, such as the Water Framework Regulations, would help to reduce the potential for this to occur. Policies in the County Development Plan also seek to protect and enhance water quality (Water Quality and Groundwater Protection Policies CPO12.92 – CPO12.103). The LAP provides an opportunity to ensure that development is located and designed to take into account the sensitivity of the water environment; to plan for adequate wastewater infrastructure; to incorporate sustainable drainage systems (SuDS); and to promote water efficiency and grey water recycling.

# Corresponding Environmental Protection Objectives in the EPO Framework

- Environmental Protection Objective 7: Water Preserve and enhance the quality and quantity of waterbodies and groundwater.
  - Does the LAP maintain or improve the quality of waterbodies and groundwater by avoiding adverse impacts from pollution / changes to drainage?
  - Does the LAP minimise and mitigate runoff from new development and infrastructure?
  - Does the LAP minimise inappropriate development in groundwater Source Protection Areas?
  - Does the LAP promote the efficient use of water, such as minimising water consumption and abstraction and by encouraging re-use of grey and rainwater?

# Chapter 11

Cultural heritage including architectural and archaeological heritage

# **Baseline information**

Due to the potential for effects from the implementation of the Longford Town LAP to extend beyond the Longford Town boundary, a description of the baseline information relevant to both Longford Town and County is provided in the subsequent paragraphs in relation to 'cultural heritage including architectural and archaeological heritage'.

## Current baseline information

**11.1** Longford has a range of unique heritage assets that contribute to the character of the county. Some of the most significant visible monuments include the portal tomb at Aughnacliffe, ringforts, standing stones, an Iron age timber roadway (toghers) at the Corlea Trackway Visitor Centre, and the linear earthworks that make up the Black Pigs Dyke in north Longford. The locations of Longford's heritage assets are shown in **Figure 11.1**.

**11.2** The Record of Protected Structure (RPS) is a live register of assets that the local authority considers to be of special interest from an architectural, historical, archaeological, artistic, cultural, scientific, social or technical perspective. There are 531 Protected Structures within County Longford **[See reference** 134] of which 154 are located within Longford Town, including Sean Connolly Barracks, St Mel's Cathedral and St. Mel's College. Of the 154 Protected Structures in Longford Town, 125 of these are also listed on the

# **Chapter 11** Cultural heritage including architectural and archaeological heritage

National Inventory of Architectural Heritage **[See reference** 135**]**. Within Longford Town there are also 20 areas identified as 'zones of notification' around the protected monuments.

**11.3** Architectural Conservation Areas (ACA) are places, areas, or groups of structures or townscape that are of special architectural, historical, archaeological, artistic, cultural, scientific, social or technical perspective. There are two ACAs within the county:

- Ardagh Town; and
- Battery Road, Longford Town.

**11.4** As stated above, Longford Town contains one ACA along Battery Road. Battery Road is located in the northern portion of the town and the ACA encompasses an area stretching from the existing roundabout at Lisbrack Road in the north, down to and including Church Street in the south. The ACA is centred along the main vehicular carriageway, Battery Road. The characteristics of the ACA for which it is designated include the large plot sizes and distinct spatial quality, the architectural styles of the houses, distinct landscaping, historic boundary walls and nineteenth century footpath.

**11.5** There are also over 1,700 archaeological sites and monuments identified and recorded in the Record of Monuments and Places (RMP), with numerous sites in Longford Town listed on the RMP for their archaeological significance. Of these, there are 380 monuments which are also included on the Register of Historic Monuments (RHM) [See reference 136]. Other key archaeological and heritage assets within the county include:

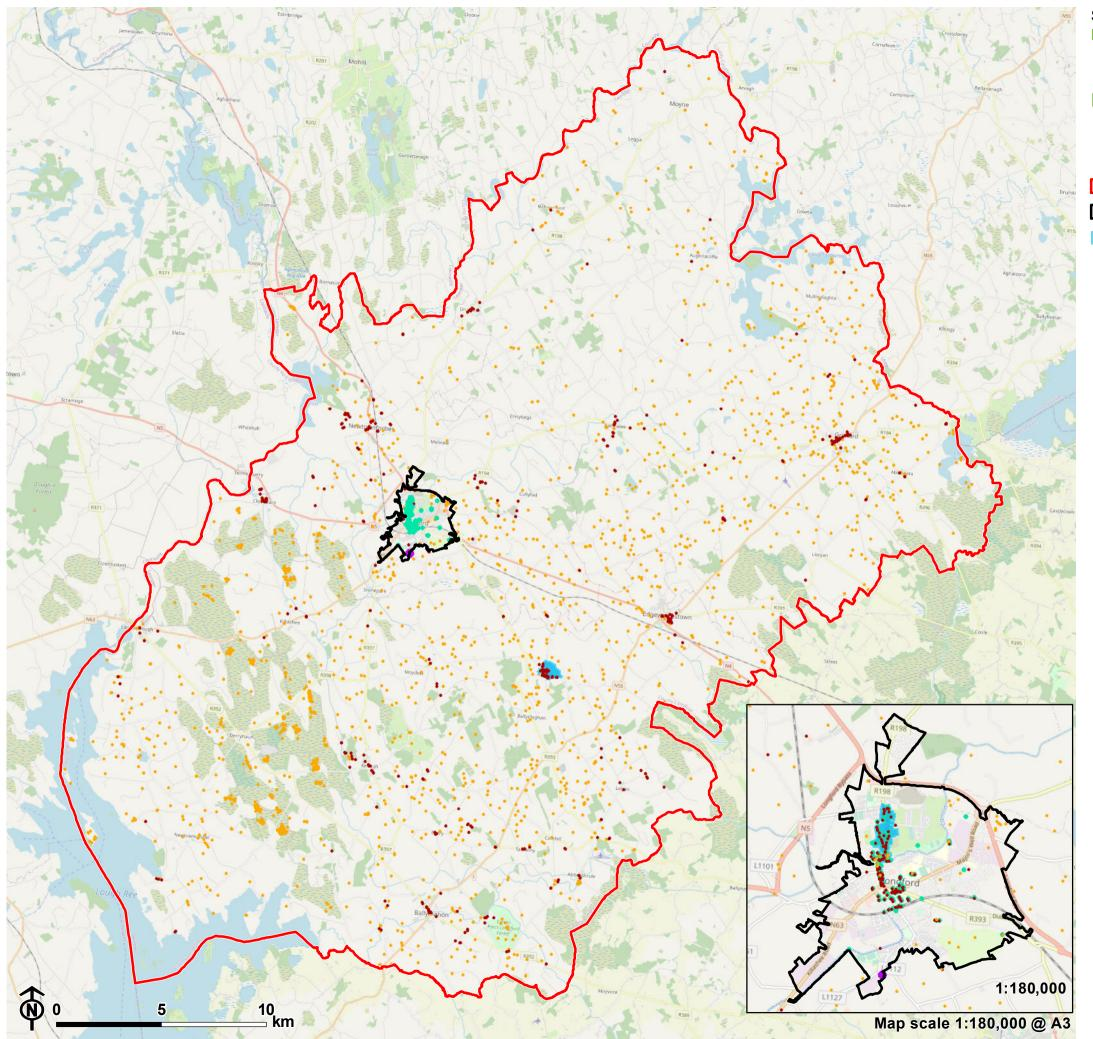
- Six National Monuments in State ownership or guardianship.
- 10 monuments protected under Preservation Orders, of which two are in Longford Town, namely the church and ecclesiastical enclosure in Aghafad.
- **57** monuments of Archaeological, Historical and Cultural Interest.

**Chapter 11** Cultural heritage including architectural and archaeological heritage

**11.6** Archaeological structures may appear on both the RMP and the RPS. There are two specific archaeological sites of specific importance within the county. These are:

- Corlea Bog Trackway the visitor centre on the site conserves an Iron Age bog road which was built in the year 148 BC across surrounding bogland.
- Granard: Norman Motte the visitor centre celebrates Ireland's highest Norman motte built in 1199.

**11.7** Longford Town is identified as a historic town in need of regeneration in the Eastern and Midlands RSES and Longford County Development Plan 2021-2027, partly due to the high number of prominently located vacant or derelict historic building stock.



© OpenStreetMap (and) contributors, CC-BY-SA



#### Figure 11.1: Heritage Assets

- Longford County
- Longford Town LAP Study Area
  - **Conservation Area**
  - Record of Protected Structure
  - National Monument

•

•

- National Inventory of Architectural Heritage
- Monuments with Preservation Order



CB:AHB EB:mcginley\_m LUC FIG11\_1\_HeritageAssets\_A3L 22/03/2023 Source: Longford CC, DCHG, OSM, DHLGH, HC, OSi

# Projected baseline information

**11.9** As identified above, Longford Town is identified as a historic town in need of regeneration in the Eastern and Midlands RSES and Longford County Development Plan 2021-2027. Without targeted action, it is likely that the condition of historic buildings will deteriorate, with more historic buildings falling into disrepair and potentially become derelict. The Council is committed to working with stakeholders in the promotion of heritage-led regeneration which is likely to result in the regeneration of prominently located vacant or derelict historic building stock in the future [See reference 137]. Many opportunities exist for the sensitive and adaptive reuse of Protected Structures, historic building stock and industrial structures in the town. Examples of heritage-led regeneration plans are the Connolly Barracks and the Camlin Quarter area in Longford Town. Furthermore, investment programmes, including the Croí Cónaithe Fund and Urban Regeneration and Development Fund, support a proactive approach to rejuvenating towns and villages in Ireland which are likely to have a positive effect on the regeneration of vacant or derelict historic building stock.

**11.10** The historic environment can be considered a finite resource. It cannot be replaced and is susceptible to decline over time as historic features experience degradation and decay. However, cultural heritage as a whole can evolve and change, and features which are not currently considered a valued part of the historic environment may become so in the future, either due to their uniqueness, past use or historic and cultural significance.

**11.11** At a local level within County Longford and Longford Town, new development, infrastructure and environmental pressures such as extreme weather and flooding present risks to cultural heritage assets.

# Key environmental issues and likely evolution without the Longford Town LAP

**11.12** There are many heritage assets and areas of historical and cultural interest in Longford that could be adversely affected by poorly located or designed development. The increasing occurrence of extreme weather events means that all cultural asset structures, particularly those in a ruinous or dilapidated condition, are susceptible to the effects of climate change. Air pollution can also contribute to the degradation of heritage assets. Increasing transport levels from the projected population increase can have a range of direct and indirect effects on heritage assets including effects from noise and air pollution from busy traffic in close proximity to culturally significant areas which may make them less appealing to visit or decrease their visual amenity.

**11.13** In the absence of the Longford Town LAP, the statutory protection of important heritage assets, such as the protection of RPS and ACA designations through the Planning and Development Act and the National Monuments Acts would continue to apply, as well as the policies in the Longford County Development Plan (Built and Cultural Heritage Policies CPO 11.1 - 11.57) which support the conservation and enhancement of heritage assets and their settings and the promotion of access to and understanding of heritage assets in Longford.

**11.14** However, the Longford Town LAP provides opportunities to protect these assets (including their settings) from inappropriate development at a local level. It is likely that the maintenance and management of existing buildings and infrastructure, and the delivery of any new development, would be required to consider the potential effects on any nearby heritage assets and historic areas, and to incorporate elements that help to enhance their setting.

**11.15** The Longford Town LAP also supports heritage-led urban regeneration of the historic town including at Connolly Barracks and the Camlin Quarter area

of the town. The regeneration of the town will protect and enhance heritage assets and their settings, as well as improve accessibility and interpretation of distinctive features of local heritage.

# Corresponding Environmental Protection Objectives in the EPO Framework

- Environmental Protection Objective 8: Cultural heritage including architectural and archaeological heritage - Conserve and enhance the significant qualities, fabric, setting and accessibility of Longford's historic environment.
  - Does the LAP conserve designated and undesignated heritage assets, including their setting and their contribution to wider local character and distinctiveness, avoiding adverse effects on their significance from direct loss, damage, or detraction from their setting?
  - Does the LAP support heritage-led regeneration of Longford Town?
  - Does the LAP improve access to, as well as enjoyment and understanding of, the local historic environment?

# Chapter 12 Landscape

# **Baseline information**

Due to the potential for effects from the implementation of the Longford Town LAP to extend beyond the Longford Town boundary, a description of the baseline information relevant to both Longford Town and County is provided in the subsequent paragraphs in relation to 'landscape'.

## Current baseline information

**12.1** Longford has a rich and diverse landscape. A Landscape Character Assessment (LCA) **[See reference** 138] is contained within the Longford County Development Plan. The LCA identifies seven broad Landscape Character Types (LCT) within the county as set out below. **Figure 12.1** illustrates the location of each LCT in the county.

- Unit 1 Northern Drumlin Lakeland (low to medium with some high sensitivity in the vicinity of the lakes and designated scenic routes).
- Unit 2 Northern Upland (medium to high sensitivity).
- Unit 3- Shannon Basin/Lough Ree (medium sensitivity along the southern-eastern border to high sensitivity along the shores of the lake, islands, the riverbanks and in the vicinity of the aquifer).
- Unit 4 Central Corridor (generally low sensitivity. Potential areas of medium to high sensitivity in the vicinity of protected woodlands, riverbanks and in the vicinity of the aquifer).

- Unit 5 Inny Basin (generally low sensitivity. Potential areas of medium to high in the vicinity of protected woodlands and riverbanks).
- Unit 6 Peatlands (visual sensitivity generally low as their flat nature allows development to be accommodated with minimum screening needed to achieve integration into its surrounds. An exception to this designation is the vicinity of the Royal Canal where sensitivity is high. In environmental terms, sensitivity is medium to high due to the limited capacity of the receiving environment).
- Unit 7 Open agricultural (visual sensitivity generally low to medium. Exception in the vicinity of the Royal Canal, the River Inny, in Upland Areas with designated scenic views and in proximity to the heritage village of Ardagh where sensitivity is high).

**12.2** Longford Town and its environs are located within **Unit 4 – Central Corridor** LCT. Longford Town is the dominant settlement in the county in terms of population, economic activity, level of service, infrastructure and connectivity. The urban network is strongest in this area of the county with a defined hierarchical system dominated by the settlements of Longford, Edgeworthstown and Newtownforbes which are situated along the main transport routes. The road network is dense in this area of the county due to the relatively flat topography. Agriculture is well developed in the wider LCT surrounding Longford Town and the main industrial centre of the county is located at Longford Town with major installations at Lisnamuck/Templemichael, Townsparks, Ballymacormack and the Athlone Road. There is a high capacity for the absorption of additional development in this LCT compared to other areas of the county due to the existing strong urban network [See reference 139]. In response to this the Longford CDP zoned the land in the town into the following categories:

- Town core uses including retail, residential, commercial and other uses.
- Residential development (e.g. potential sites may range from small gap infill, unused or derelict land, sites within an established residential area.)
- Residential development with the provision of necessary social and physical infrastructure (new residential development in an area).

- Strategic residential reserve (longer-term housing requirements).
- Industrial/workshop, warehouse and commercial, and/or business development (e.g. offices).
- Recreational open space and ancillary structures.
- Educational, health, social, cultural, religious and community facilities.
- Area of constrained land use (management and sustainable use of flood risk areas).

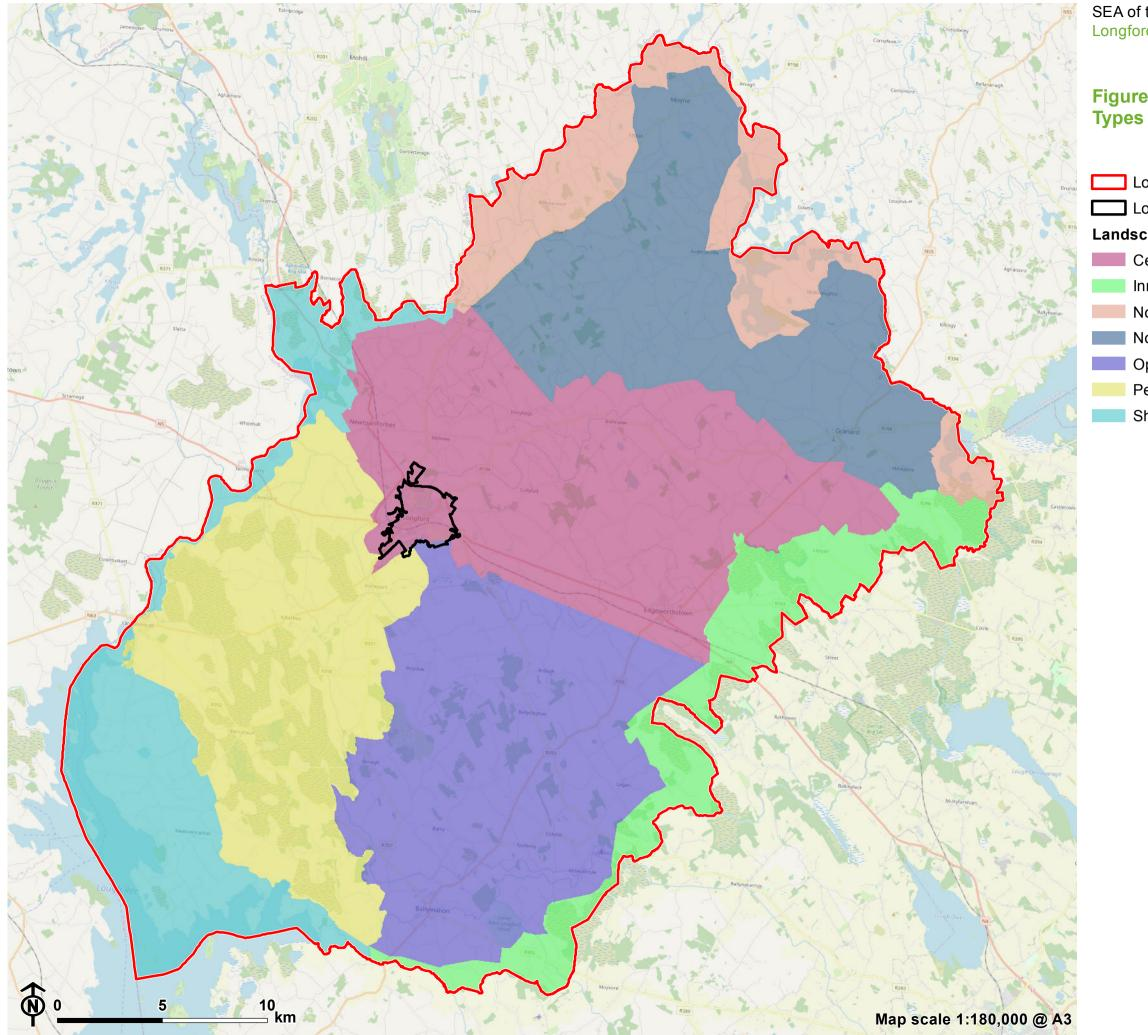
**12.3** Longford Town is identified as a town in need of regeneration in the Eastern and Midlands RSES and Longford County Development Plan 2021-2027. Several strategic sites are designated as regeneration areas in the Longford CDP including:

- Connolly Barracks / Northern Quarter.
- Market Square.
- Ballymahon Street.
- Longford Shopping Centre.
- Little Water Street.
- Athlone Road Commercial/Industrial Area.
- The Mall and Camlin Village.

**12.4** These areas contain lands that detract from the overall area in which they are situated, either by way of heightened levels of vacancy (commercial, industrial, residential) or through poor maintenance and/or dereliction, or a mix of these attributes. These areas are prominently located and have a significant visual impact that affects the overall image and investment potential of Longford Town [See reference 140].

**12.5** Longford has many vantage points offering attractive views from upland areas, along river valleys and boglands. The Longford CDP identifies two types of views: 1) Full (uninterrupted) and 2) Intermittent (broken or sporadic). A 'full

(uninterrupted) protected view' is identified passing through Longford Town, along the N63 to Lanesborough **[See reference** 141].



© OpenStreetMap (and) contributors, CC-BY-SA

CB:AHB EB:mcginley\_m LUC FIG12\_1\_LCT\_A3L 09/03/2023 Source: Longford CC, OSM, OSi

SEA of the Longford Town Local Area Plan Longford County Council



# Figure 12.1: Landscape Character

- Longford County
- Longford Town LAP Study Area

#### Landscape Character Type

- Central Corridor
  - Inny Basin
  - Northern Drumlin Lakeland
- Northern Upland
  - **Open Agricultural**
  - Peatlands
  - Shannon Basin/Lough Ree



## Projected baseline information

**12.7** Major transport infrastructure, renewable / non-renewable energy developments (e.g. large-scale windfarms and the extension to the Ballymahon Gas Pipeline), and regeneration projects are likely to be key drivers for landscape change in the county. The development of the following projects is likely to influence the townscape of Longford Town:

- N4/M4 Mullingar to Longford (Roosky) upgrade The portion of road which will be upgraded passes through Edgeworthstown, Longford Town and Newtownforbes in County Longford [See reference 142].
- The Royal Canal Way The 16.5km Cloondara Greenway forms part of the extended Royal Canal Quay which provides an off-road trackway between Longford to Killashee and along the Royal Canal towards Cloondara Harbour. This will provide a multi-purpose active transport route that connects to the ongoing improvements to the Royal Canal Way, which extends to Dublin.
- 'Longford Connected' and the 'Camlin Quarter Regeneration Project' aim to deliver urban realm improvements and improve the environmental quality, walkability and liveability of the town and enhance the existing townscape. The Camlin Quarter Regeneration Project includes Connolly Barracks, Church Street, Great Water Street, Little Water Street and the Albert Reynolds Peace Park.

# Key environmental issues and likely evolution without the Longford Town LAP

**12.8** Major new development projects, including those relating to transport infrastructure, renewable and non-renewable energy development, and regeneration and public realm enhancements have the potential to influence both positive and negative landscape / townscape change. In the absence of

#### Chapter 12 Landscape

the Longford Town LAP, the policies in the Longford County Development Plan will apply which seek to conserve and enhance the uniqueness of each LCT; preserve important views; support public realm improvements; encourage the redevelopment of infill / brownfield land in preference to greenfield sites; support the regeneration of key strategic sites in Longford Town; and develop the green and blue infrastructure network (Landscape Character policies CPO14.1 – CPO14.37; Regeneration policies CPO6.62 – 6.85; and Green Infrastructure policies CPO13.1 – CPO13.35).

**12.9** The Longford Town LAP offers an opportunity to ensure that the variation in landscape character is taken into account in the design and siting of new development, and that opportunities for the protection and enhancement of the landscape are maximised. The LAP provides an opportunity to ensure that local level landscape sensitivities are protected from inappropriate development; Longford Town's landscape and townscapes are enhanced, particularly areas that currently detract from the overall landscape quality of the town; and urban and rural connectivity is enhanced which will deliver improved access to valued landscapes, townscapes and viewpoints. Without the LAP, these sustainability issues would be less well addressed, and the opportunities may not be fully exploited.

# Corresponding Environmental Protection Objectives in the EPO Framework

- Environmental Protection Objective 9: Landscape Conserve and enhance Longford's landscape and townscape, ensuring development does not detract from the quality of views and local distinctiveness.
  - Does the LAP adversely impact, protect or enhance the townscape and visual amenity of Longford Town?
  - Does the LAP reduce the amount of derelict, degraded and underused land?

- Does the LAP encourage a scale/density of development in keeping with important and valued features of the local landscape?
- Does the LAP encourage high-quality design principles to respect local character and visual amenity?
- Does the LAP encourage the retention and planting of green infrastructure alongside development to protect landscape character and create a sense of place?
- Does the LAP improve access to valued landscapes, townscapes and viewpoints, including by sustainable and active travel modes to reduce the impact of road traffic?

# Chapter 13 Material assets

# **Baseline information**

Due to the potential for effects from the implementation of the Longford Town LAP to extend beyond the Longford Town boundary, a description of the baseline information relevant to both Longford Town and County is provided in the subsequent paragraphs in relation to 'material assets'.

This chapter should be read in conjunction with 'Road travel and associated energy consumption' in **Chapter 7: Climatic factors**.

**13.1** Material assets and resources are broad terms, taken in this context to mean physical materials that are valued and/or used by people. These can include buildings and infrastructure, transport routes, minerals and land. Assets and resources relating to population and housing, energy, landscape, cultural heritage, biodiversity, and soil and water resources are examined under other headings in this report.

13.2 The material assets and resources that are considered in this section are:

- Transport infrastructure.
- Waste.

## Transport infrastructure

### **Current baseline information**

13.3 The transport network in County Longford is shown in Figure 13.1.

#### Road network

**13.4** County Longford is traversed by four national road:

- N4 Dublin to Sligo (passing through Edgeworthstown and Longford Town).
- N5 Longford Town to Westport/Castlebar.
- N63 starts in Longford Town, passing Lanesborough and continuing in the direction of Galway until it merges with the M18 in Annagh Cross.
- N55 from Cavan to Athlone takes a north-south route through the east of the county, passing through Granard, Edgeworthstown and Ballymahon.

**13.5** There are also nine regional routes connecting these as well as a network of country roads.

**13.6** Longford Town is strategically positioned at the meeting of two of Ireland's National Primary Routes, the N4 and N5, and the National Secondary Routes, the N55 and N63.

#### Public transport network

**13.7** The Dublin – Sligo rail line traverses the county from east to west alongside the N4. The rail line serves Longford Town and Edgeworthstown stations. During the working week there are ten trains in each direction. Journey times are approximately 2 hours to Dublin and 1 hr 25 mins to Sligo. According

to the National Transport Authority Heavy Rail Census Report in 2019 **[See reference** 143], passenger volumes at Longford and Edgeworthstown are both at a little under 1,000 passengers in each direction, with slightly more passengers travelling through Edgeworthstown than Longford.

**13.8** There are also a number of bus and coach which connect through County Longford. These services are operated by Expressway, Bus Éireann, TFI, Local Link and M4 Direct:

- Expressway Services:
  - 22: Dublin Ballina
  - 23: Dublin Sligo
- Bus Éireann Routes:
  - 65: Galway Athlone Cavan Monaghan
  - 73: Waterford Athlone Longford
  - 111A: Cavan Granard Delvin
  - 425 Galway Mountbellew Roscommon Longford
  - 463: Longford Carrigallen
  - 466: Athlone Ballymahon Longford
  - 467: Longford Lanesborough Roscommon
- Transport for Ireland Service:
  - 975: Cavan Crossdoney Drumlish Longford
- M4 Direct Service
  - 842: Ballymahon Edgeworthstown Dublin

**13.9** Within the county, local connections are provided by on-demand bus services Local Link however the frequencies of currents services are limited **[See reference** 144].

**13.10** The Draft Longford LTP **[See reference** 145**]**, which is being prepared to inform the LAP, identifies the following constraints associated with public transport in the town:

- Only two train stations within the county at Longford Town and Edgeworthstown.
- Infrequent local bus services.
- Scheduling issues between transport modes.
- Longer bus journey times compared to car journeys.
- The accessibility of the train stations by walking and cycling is an issue.

#### Walking, wheeling and cycling network

**13.11** The active travel network in County Longford comprises footpaths, Greenways and cycle paths. With relatively compact town centres, including in Longford Town, distances are walkable. However, the pedestrian network generally will cover the town centre area but disappears at the edge of the settlement, which disconnects settlements from each other **[See reference** 146].

**13.12** The Royal Canal Greenway is one of the most popular active travel routes and connects Longford Town and Cloondara. The Greenway provides a high-quality travel with segregated facilities for active modes of travel.

**13.13** The existing cycle network in the county is largely similar to the walking network and includes the Royal Canal Greenway and the Peatland Trails. Moreover, there are some signed on-road cycle routes across the county which require cyclists to share the road with motorised vehicles. There are a number of segregated cycling projects under construction within Longford Town, however, these provide only limited improvements to the accessibility of key destinations within the town **[See reference** 147].

**13.14** The Draft Longford LTP, **[See reference** 148], which is being prepared to inform the LAP, identifies the following constraints associated with active travel in Longford Town:

- Lack of safe crossings and facilities (especially at roundabouts and on Longford Main Steet).
- Fragmentation and variable quality of the cycle network.
- Lack of permeability between key areas in the town and to key destinations (e.g. schools, train station, etc.).
- Lack of footpaths, or only on one side, particularly around the edges of Longford Town.
- Limited cycling facilities in Longford Town (Main Street / Earls Street).
- Physical barriers to the active travel network from the rail and national road infrastructure, and waterways.

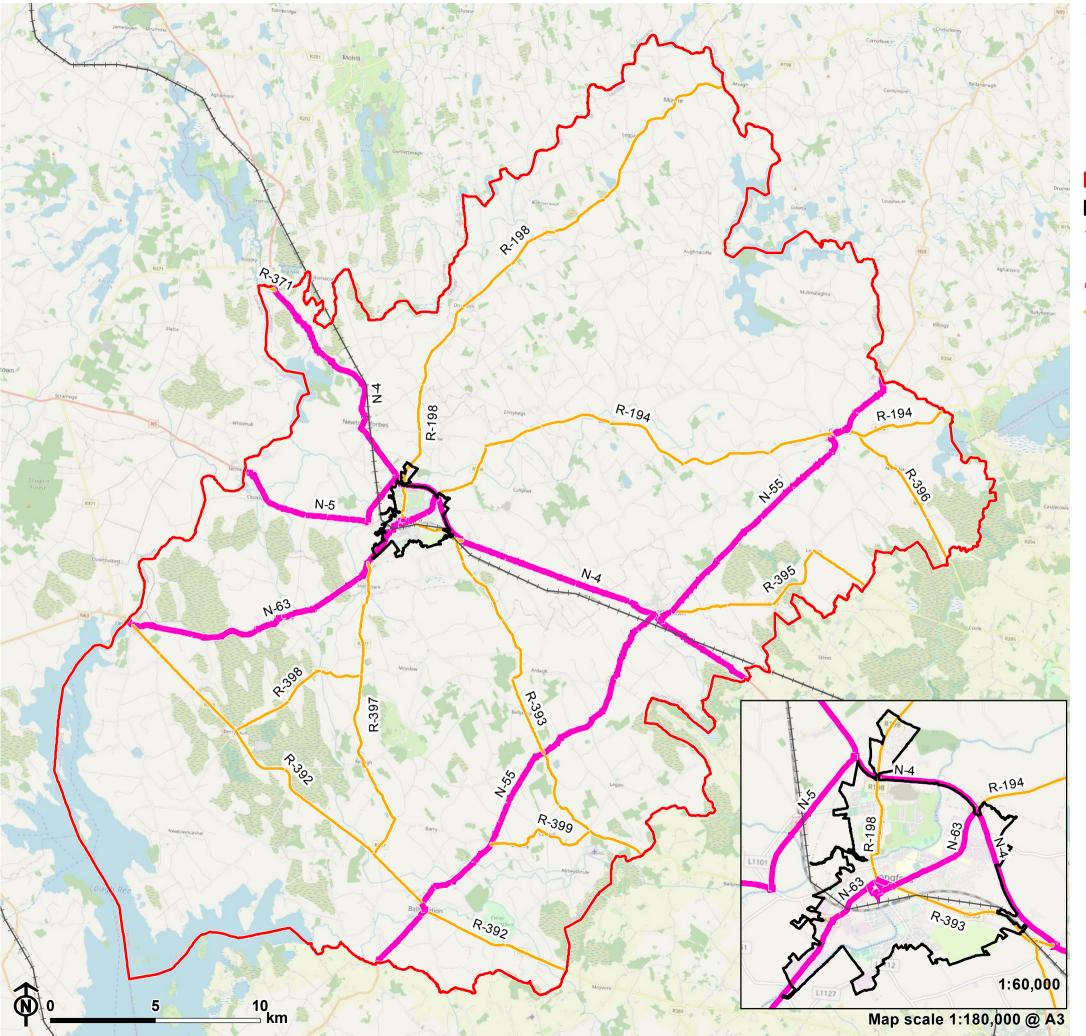
## **Projected baseline information**

**13.15** The predicted growth of Longford's population will increase pressure on Longford's infrastructure, including its transport systems. Further to this, effects of climate change are predicted to result in disruption to transport infrastructure and services in the future. Potential impacts include deterioration of road surfaces impacting local transport networks and businesses. There are several transport projects in the pipeline which will significantly alter the transport network in Longford, most notably:

- N4/M4 Mullingar to Longford (Roosky) upgrade The portion of road which will be upgraded passes through the settlements of Edgeworthstown, Longford and Newtownforbes [See reference 149].
- The Royal Canal Way The 16.5km Cloondara Greenway forms part of the extended Royal Canal Quay which provides an off-road trackway between Longford to Killashee and along the Royal Canal towards Cloondara Harbour. This will provide a multi-purpose active transport route

that connects to the ongoing improvements to the Royal Canal Way, which extends to Dublin.

- National Cycle Network Connecting Longford Town to Roscommon in the south-west and Sligo in the north.
- 'Longford Connected' and the 'Camlin Quarter Regeneration Project' aim to deliver urban realm improvements and improve the environmental quality, walkability and liveability of the town.
- Interurban cycle and walking connections in Longford Town.



© OpenStreetMap (and) contributors, CC-BY-SA



#### **Figure 13.1: Transport Networks**

- Longford County
- Longford Town LAP Study Area
- ----- Railway
- **Road Network**
- National Road
  - Regional Road



CB:AHB EB:mcginley\_m LUC FIG13\_1\_TransportNetworks\_A3L 23/03/2023 Source: Longford CC, OSM, OSi

#### Waste

#### **Current baseline information**

**13.16** At national level, Ireland has seen significant change in recent decades in how it manages its municipal waste. Disposal to landfill fell sharply from over 80% in 2001 to 15% in 2019. Most municipal waste diverted from landfill goes to energy recovery. However, recycling rates have largely plateaued since 2010 and have slipped in recent years, from 40% in 2017 to 37% in 2019. Whilst 2019 rates ensure that Ireland is compliant with the Waste Framework Directive's municipal recycling target of 50% by 2020, recycling trends indicate that the country faces a significant challenge meeting the EU's future targets for 2025 (55%) and 2035 (65%) **[See reference** 150].

**13.17** In 2012, Longford produced 9,591 tonnes of household managed waste. The Eastern and Midlands Region Waste Management Plan 2015-2021 [See reference 151], which covers 12 local authorities including County Longford, is responsible for addressing the generation and management of waste in the Region. The Plan aims to rethink the approach to managing waste, according with the transition to a more circular and bio economy.

**13.18** In County Longford, there are 18 sites with permits to accept and clean soil and stone and 2 sites with permits to accept inert construction and demolition waste **[See reference** 152].

### **Projected baseline information**

**13.19** In terms of how waste arisings are managed, recent national trends are predicted to continue; with gradual reductions in the proportion landfilled. Recycling trends suggest that recycling rates will remain at a similar level without significant intervention. These projections are also highly dependent on other variables, including population growth and the implementation of

#### Chapter 13 Material assets

infrastructure and regeneration projects. Ireland's National Waste Policy 2020-2025 – A Waste Action Plan for a Circular Economy **[See reference** 153] sets out how Ireland is fully committed to transitioning to a circular economy.

# Key environmental issues and likely evolution without the Longford Town LAP

**13.1** Longford Town experiences high levels of car dependency and ownership with low levels of public transport usage, poor train frequencies, limited bus services and connectivity, fragmented and poor cycling facilities, and traffic/parking issues along Main Street.

**13.2** In the absence of the Longford Town LAP, the policies in the Longford County Development Plan would apply (Transport policies CPO5.1 – CPO5.80). These support measures to reduce dependency on cars; improve traffic and travel management; develop active travel networks; support a modal shift from private car use to walking, cycling and public transport; and to direct new development to sustainable locations which limits the need to travel and offer a choice of transport modes. However, without targeted action at the local level, it is anticipated that car dependency will continue to increase with the rising population. The Longford Town LAP provides an opportunity to develop an accessible and inclusive transport network that supports the needs of the population of Longford Town by:

- Reducing dependency on cars in favour of increased walking, cycling and public transport use.
- Supporting a modal shift from private car use to public transport and active travel.
- Reducing road accidents and creating a sense of safety for all transport network users.

**13.3** New development and population growth will generate additional waste which should be managed according to the waste hierarchy. In the absence of the LAP, the Eastern and Midlands Waste Management Plan 2015-2021 [See reference 154] would apply which supports driving waste management up the

waste hierarchy. However, the LAP provides the opportunity to guide the sustainable use of resources and minimise waste impacts by:

- promoting the use of locally sourced, reclaimed, recycled or low environmental impact materials in construction; and,
- encouraging the re-use/enhancement (to high standards of sustainable resource-efficient design) of existing buildings and infrastructure.

# Corresponding Environmental Protection Objectives in the EPO Framework

- Environmental Protection Objective 10: Material assets Use resources intelligently, optimising reuse and recovery of materials, minimising impacts on existing infrastructure and the transport network.
  - Does the LAP optimise existing infrastructure and provide new infrastructure sufficient to meet demand?
  - Does the LAP maximise energy efficiency and minimise the consumption of non-renewable energy?
  - Does the LAP encourage the re-use/enhancement of existing buildings and promote the use of recycled and secondary materials in construction?
  - Does the LAP support the efficient use of natural resources, minimising waste and promoting appropriate waste management?

# Chapter 14 Proposed framework for assessing significant environmental effects

**14.1** A key purpose of Scoping is to set out sufficient details about the proposed methodological framework for the assessment of environmental effects to allow the consultees to form a view on this matter. It is proposed to use an objectives-led assessment which will involve assessing the Longford Town LAP and its reasonable alternatives against defined Environmental Protection Objectives (EPOs) for each of the SEA scoped-in topic areas. The assessment will be supported by other tools such as GIS-based spatial analysis and other quantitative data as available.

**14.2** The preceding chapters have identified the environmental characteristics and key environmental issues relating to the Longford Town LAP and the key influences from external plans and programmes. This chapter uses that information to set out a series of draft EPOs. These will be used in the Environmental Report to provide a framework against which to assess the likely environmental effects of the LAP and, subsequently, monitor implementation of the plan.

**14.3** The EPOs and appraisal guidance (which provide a guide to the factors that should be considered when carrying out assessments) set out in the EPO Framework are subject to change as new information comes to light during the SEA process. No recommendations for changes to the EPO Framework were received at consultation with statutory consultation bodies.

**14.4** The EPO framework is set out overleaf; each primary bullet point constitutes an EPO and the sub-bullet points set out further guidance to help guide the appraisal of each objective. The EPO framework is structured to encompass each SEA topic, however some topics are covered in more than

**Chapter 14** Proposed framework for assessing significant environmental effects

one EPO. **Table 14.1** details each SEA topic and the corresponding Environmental Protection Objective(s).

SEA topic	SEA objective
Biodiversity, flora and fauna	EPO 1: Biodiversity, flora and fauna
Population and human health	EPO 2: Population and human health EPO 3: Energy climate change mitigation EPO 4: Flood risk and climate change adaptation EPO 5: Air EPO 6: Soil EPO 7: Water
Climatic factors	EPO 3: Energy climate change mitigation EPO 4: Flood risk and climate change adaptation EPO 5: Air
Air	EPO 5: Air
Soil	EPO 6: Soil
Water	EPO 7: Water
Cultural heritage, including architectural and archaeological heritage	EPO 8: Cultural heritage, including architectural and archaeological heritage
Landscape	EPO 9: Landscape
Material assets	EPO 10: Material assets EPO 2: Population and human health

#### Table 14.1: SEA topic and corresponding EPOs

# **EPO framework**

## EPO 1: Biodiversity, flora and fauna

- Conserve and enhance Longford's biodiversity including designated sites, habitats and protected species.
  - Does the LAP conserve and enhance designated and undesignated ecological assets, including promoting habitat connectivity; avoiding fragmentation; and adverse impacts on habitats and species from development-related changes to air quality, water quality and quantity, noise levels and light levels?
  - Does the LAP maintain and enhance the nature network of ecological assets and green/blue spaces, taking into account the impacts of climate change?

## EPO 2: Population and human health

- Create a healthy living environment, encourage healthy lifestyles, enable people to stay independent, reduce inequalities, provide a suitable mix of new and affordable housing to meet identified needs of the whole community, and ensure adequate access to services and facilities for all.
  - Does the LAP provide the amount and mix (size, tenures) of homes to meet local needs over the plan period?
  - Will it increase the range and affordability of housing to support the growing population and for all social groups?
  - Will the LAP address the housing needs of older people, disabled people and vulnerable groups e.g., accessible and adaptable housing, extra care housing or sheltered housing?
  - Does the LAP reduce the quantity of vacant homes in the town?
  - Does the LAP reduce the need to travel by private car to access essential services, facilities and employment areas?

**Chapter 14** Proposed framework for assessing significant environmental effects

- Does the LAP promote healthy lifestyles by encouraging and facilitating active travel, such as walking and cycling?
- Does the LAP promote physical activity and outdoor recreation by maintaining, connecting and creating a range of accessible, new, high quality, multifunctional open spaces, green and blue infrastructure, recreation, play and sports facilities?
- Does the LAP protect physical and mental health and wellbeing by preventing, avoiding and mitigating adverse health effects associated with air pollution, noise, vibration, odour, and contamination of land and water?

## EPO 3: Energy and climate change mitigation

- Minimise greenhouse gas emissions and encourage energy efficiency and the transition to renewable / low carbon energy sources in new developments.
  - Does the LAP minimise energy consumption and greenhouse gas emissions from transport, domestic, commercial and industrial sources?
  - Does the LAP promote energy efficiency by encouraging the use of energy efficient buildings and the use of renewable or low carbon energy sources in development?
  - Does the LAP encourage the provision of renewable energy infrastructure in appropriate locations?
  - Does the LAP encourage the use of sustainable construction methods and materials in development, with a focus on reducing the embodied carbon in new buildings and infrastructure?

# EPO 4: Flood risk and climate change adaptation

- Reduce the risk and effects of flooding, both now and in the future.
  - Does the LAP seek to build resilience and adapt to the impacts of climate change such as flood, drought, overheating and extreme weather events particularly on groups more vulnerable to the effects of climate change?
  - Does the LAP direct development away from areas at highest risk of flooding and avoid inappropriate development in areas at risk of flooding, taking into account the effects of climate change and mitigate residual risks without increasing flood risk elsewhere?
  - Does the LAP promote the use of SuDS, where appropriate?
  - Does the LAP encourage the creation, management and enhancement of a coherent green and blue infrastructure (GBI) network?
  - Does the LAP identify, allocate and safeguard open space for flood storage, where appropriate?
  - Does the LAP seek to manage current and future flood risks to the historic environment?

## EPO 5: Air

- Improve air quality by reducing emissions and concentrations of harmful atmospheric pollutants and avoiding their emission.
  - Does the LAP improve air quality by minimising pollutant emissions from all sources?
  - Does the LAP reduce the need to travel by petrol or diesel vehicles?
  - Does the LAP encourage a modal shift to sustainable modes of transport by supporting maintenance and expansion of public and active transport networks?

**Chapter 14** Proposed framework for assessing significant environmental effects

Does the LAP support the provision of facilities for electric vehicle charging?

## EPO 6: Soil

- Conserve and enhance Longford's soil resources and geological sites.
  - Does the LAP help to maintain Longford's soil resources by directing new development to brownfield / previously developed land in preference to greenfield land, where appropriate?
  - Does the LAP avoid the loss of best and most versatile agricultural land?
  - Does the LAP conserve designated and undesignated geological assets?

# EPO 7: Water

- Preserve and enhance the quality and quantity of waterbodies and groundwater.
  - Does the LAP maintain or improve the quality of waterbodies and groundwater by avoiding adverse impacts from pollution / changes to drainage?
  - Does the LAP minimise and mitigate runoff from new development and infrastructure?
  - Does the LAP minimise inappropriate development in groundwater Source Protection Areas?
  - Does the LAP promote the efficient use of water, such as minimising water consumption and abstraction and by encouraging re-use of grey and rainwater?

# EPO 8: Cultural heritage including architectural and archaeological heritage

- Conserve and enhance the significant qualities, fabric, setting and accessibility of Longford's historic environment.
  - Does the LAP conserve designated and undesignated heritage assets, including their setting and their contribution to wider local character and distinctiveness, avoiding adverse effects on their significance from direct loss, damage, or detraction from their setting?
  - Does the LAP support heritage-led regeneration of Longford Town?
  - Does the LAP improve access to, as well as enjoyment and understanding of, the local historic environment?

# EPO 9: Landscape

- Conserve and enhance Longford's landscape and townscape, ensuring development does not detract from the quality of views and local distinctiveness.
  - Does the LAP adversely impact, protect or enhance the townscape and visual amenity of Longford Town?
  - Does the LAP reduce the amount of derelict, degraded and underused land?
  - Is the scale/density of development in keeping with important and valued features of the local landscape?
  - Does the LAP encourage high-quality design principles to respect local character and visual amenity?
  - Does the LAP encourage the retention and planting of green infrastructure alongside development to protect landscape character and create a sense of place?

**Chapter 14** Proposed framework for assessing significant environmental effects

Does the LAP improve access to valued landscapes, townscapes and viewpoints, including by sustainable and active travel modes to reduce the impact of road traffic?

## **EPO 10: Material assets**

- Use resources intelligently, optimising reuse and recovery to keep waste to a minimum, minimising impacts on existing infrastructure and the transport network.
  - Does the LAP optimise existing infrastructure and provide new infrastructure sufficient to meet demand?
  - Does the LAP maximise energy efficiency and minimise the consumption of non-renewable energy?
  - Does the LAP encourage the re-use/enhancement of existing buildings and promote the use of recycled and secondary materials in construction?
  - Does the LAP support the efficient use of natural resources, minimising waste and promoting appropriate waste management?

## **Use of the EPO framework**

**14.5** The findings from the SEA will be presented in SEA matrices, which will include a colour coded symbol showing the score of each option (including reasonable alternatives) against each of the EPOs along with a concise justification for the score given. The SEA matrices will be presented as an appendix to the Environmental Report. Summaries of the findings for each component of the Longford Town LAP will be described in the main body of the Environmental Report.

**14.6** The use of colour coding in the matrices will allow for likely significant effects (both positive and negative) to be easily identified, as shown in **Table14.2**.

**Chapter 14** Proposed framework for assessing significant environmental effects

Table 14.2:	SEA	scoring	of	effects
-------------	-----	---------	----	---------

SEA effect	Description of effect				
++	Significant positive effect likely				
++/-	Mixed significant positive and minor negative effects likely				
+	Minor positive effect likely				
+/-	Mixed minor effects likely				
++/	Mixed significant effects likely				
-	Minor negative effect likely				
/+	Mixed significant negative and minor positive effects likely				
	Significant negative effect likely				
0	No or negligible effect likely				
?	Likely effect uncertain				
N/A	Assessment criterion not applicable				

**14.7** The dividing line between environmental scores is often quite small. Where significant effects are distinguished from more minor effects this is because, using the appraisal questions and criteria and applying professional judgement, the effect of the option in relation to achievement of the EPO will be of such magnitude that it will have a noticeable and measurable effect compared with other factors that may influence the achievement of that objective.

### Assessment of impacts and mitigation

**14.8** In undertaking the assessment of likely significant effects on the environment of the Longford Town LAP, the range of effects will include

## **Chapter 14** Proposed framework for assessing significant environmental effects

secondary, cumulative, synergistic, short, medium and long term, permanent and temporary, positive and negative effects as well as the interrelationships between the environmental topics. **Table 14.3** identifies the potential interrelated topics that will be subject to consideration during the assessment stage (green = inter-related topics; white = no relationship between topics; grey = not applicable).

**14.9** Where lack of data or technical issues arise in relation to the assessment of effects these will be acknowledged. Where significant adverse effects are identified during the SEA process, relevant and appropriate mitigation measures will be recommended in the Environmental Report. Consideration will be given to residual impacts, where relevant.

#### Table 14.3: Interaction between topics

	Biodiversity	Population and human health	Climatic factors	Air	Soil	Water	Historic and cultural heritage	Landscape	Material assets
Biodiversity									
Population and human health									
Climatic factors									
Air									
Soil									
Water									
Historic and cultural heritage									
Landscape									
Material assets									

### **Consideration of reasonable alternatives**

**14.10** One of the requirements of the SEA process is to provide an evaluation of the likely environmental consequences of reasonable alternatives to the proposals made by the Longford Town LAP. The reason for assessing alternatives is to determine if the significant adverse effects of the Longford Town LAP can be reduced or avoided. Therefore, the SEA must appraise not only the strategic priorities, zoning allocations and objectives for inclusion in the plan but also 'reasonable alternatives' to these. This implies that alternatives that are not reasonable do not need to be subject to appraisal.

**14.11** In order to be considered reasonable, the alternatives appraised by the SEA should meet the following criteria:

- take into account the geographical scope, hierarchy and objectives of the Interim TTS – be realistic;
- Be based on socio-economic and environmental evidence be justified;
- Be capable of being delivered within the LAP's timeframe and resources –
   be implementable; and
- Be technically and institutionally feasible **be viable**.

**14.12** The consideration and assessment of alternatives will be fully developed and explored in the ER, however, we would welcome feedback from the consultation bodies on potential reasonable alternatives. Longford County Council's reasons for selecting the alternatives to be included in the Longford Town LAP will be reported in the Environmental Report.

**Chapter 14** Proposed framework for assessing significant environmental effects

### Monitoring

**14.13** A monitoring programme will be developed to facilitate monitoring of environmental effects during implementation of the Longford Town LAP. This will be focussed on key impact issues identified during the assessment phase. The monitoring programme will be presented in the Environmental Report and will be informed by the monitoring programme proposed in the Longford Town LAP, as well as the monitoring programmes in the Longford County Development Plan.

## Chapter 15 Conclusion and next steps

#### **Statutory consultation process**

**15.1** Article 14C of the SEA Regulations sets out the details of the requirements for consultation with the Environmental Authorities on the scoping of the Environmental Report. In accordance with those requirements, the following relevant Environmental Authorities were notified that an SEA is to be conducted as part of the Longford Town LAP, in recognition of the likely significant effects on the environment:

- Environmental Protection Agency (EPA);
- Minister for Housing, Local Government and Heritage.
- Minister for Agriculture, Food and the Marine;
- Minister Environment, Climate and Communications; and,

**15.2** In accordance with the SEA Regulations, any adjoining planning authority whose area is contiguous to the area of the planning authority which is preparing the plan should also be notified of the SEA. Therefore, this report was issued to the adjoining local authorities of Cavan, Leitrim, Roscommon and Westmeath for their consideration.

This Scoping Report was issued to the Environmental Authorities and the adjoining local authorities for a four-week consultation period between Tuesday 28<sup>th</sup> March to Thursday 27<sup>th</sup> April 2023. The consultation period was extended by two days to account for the two bank holidays which coincided with the consultation period.

**15.3** In particular, the Environmental Authorities and adjoining local authorities were requested to consider:

- Whether the defined geographic, temporal and environmental scope is appropriate for the SEA of the Longford Town LAP, considering the role of the LAP to help meet and manage Longford Town's needs (Chapter 2).
- Whether there are any additional plans that are relevant to the SEA that should be included (Chapter 3 and Appendix A).
- Whether the baseline information provided is robust and provides a suitable baseline for the SEA of the Longford Town LAP (Chapters 5-13).
- Whether there are any additional key environmental problems and issues relevant to the LAP and SEA that should be included (Chapters 5-13).
- Whether the EPO Framework is appropriate and includes a suitable set of objectives for assessing the effects of the Longford Town LAP and its reasonable alternatives for each SEA topic (Chapter 14).

**15.4** Two consultation responses were received from Geological Survey Ireland and the Environmental Protection Agency which are detailed in **Appendix B**. The responses have been reviewed and appropriate amendments made to the detail contained in this report, including the baseline information chapters, where necessary.

### **Next steps**

**15.5** As the Longford Town LAP is drafted, it will be subject to SEA using the EPO Framework. A full Environmental Report (incorporating the later stages of the SEA process) will then be produced and made available to other stakeholders and the general public for wider consultation alongside the Draft Longford Town LAP.

## Appendix A

Review of relevant plans

# International – relevant policy and legislation

## IPCC's Sixth Assessment Report on Climate Change (2022)

**A.1** To limit and/or reduce all greenhouse gas emissions which contribute to climate change [See reference clv].

The EPO Framework should include objectives to support reduction in emissions of greenhouse gases.

## 2030 Agenda for Sustainable Development (2015)

**A.2** The 2030 Agenda **[See reference clvi]** is a plan of action for people, planet and prosperity. It seeks to strengthen universal peace in larger freedom and eradicate poverty in all its forms and dimensions. It sets out the 17 Sustainable Development Goals and 169 targets; a collection of interlinked global goals designed to be a blueprint to achieve a better and more sustainable future for all. They were developed as the future global development framework to succeed the Millennium Development Goals which ended in 2015 and are intended to be achieved by the year 2030.

The EPO Framework should include objectives to promote sustainable development.

#### UN Paris Climate Change Agreement (2015)

**A.3** The main aim of the Paris Agreement **[See reference clvii]** centres on keeping global temperature rise this century below 2°C above preindustrial levels. Frameworks are to be put in place to help achieve these goals.

The EPO Framework should include objectives to adapt and mitigate climate change.

#### The Cancun Agreement (2010)

**A.4** Shared vision **[See reference clviii]** to keep global temperature rise to below two degrees Celsius, with objectives to be reviewed as to whether it needs to be strengthened in future on the basis of the best scientific knowledge available.

The EPO Framework should include objectives support the reduction in greenhouse gas emissions and mitigation to climate change.

## Johannesburg Declaration on Sustainable Development (2002)

**A.5** Commitment to building a humane, equitable and caring global society aware of the need for human dignity for all **[See reference clix]**. Ares of focus include:

- Sustainable consumption and production patterns.
- Accelerate shift towards sustainable consumption and production 10year framework of programmed of action.
- Reverse trend in loss of natural resources.
- Renewable energy and energy efficiency.

- Urgently and substantially increase Global share of renewable energy.
- Significantly reduce the rate of biodiversity loss by 2010
- The EPO Framework should include objectives to enhance the natural environment and promote renewable energy and energy/resource efficiency.

## Florence (European Landscape) Convention (2000)

**A.6** The European Landscape Convention **[See reference clx]** is part of the Council of Europe's work on natural and cultural heritage, spatial planning and the environment. The Convention states that:

- The landscape contributes to the formation of local cultures and that it is a basic component of the European natural and cultural heritage, contributing to human well-being and consolidation of the European identity; and
- That developments in agriculture, forestry, industrial and mineral production techniques and in regional planning, town planning, transport, infrastructure, tourism and recreation and, at a more general level, changes in the world economy are in many cases accelerating the transformation of landscapes.

**A.7** The aims of this Convention are to promote landscape protection, management and planning and to organise European co-operation on landscape issues.

The EPO Framework should include objectives to protect, manage and enhance the landscape.

### World Health Organisation (WHO) Air Quality Guidelines (1999) and Guidelines for Europe (1987)

**A.8** A comprehensive set of guidelines for air quality **[See reference clxi]**. Develops consistent rules for assessing 28 chemical air contaminants. Its primary aim is to provide a basis for protecting public health from adverse effects of air pollution and for eliminating, or reducing to a minimum, those contaminants of air that are known or likely to be hazardous to human health and wellbeing. The guidelines are intended to provide background information and guidance to governments in making risk management decisions, particularly in setting standards, but their use is not restricted to this.

■ The EPO Framework should include objectives to **protect air quality.** 

#### Aarhus Convention (1998)

**A.9** Established a number of rights of the public with regard to the environment [See reference clxii]. Local authorities should provide for:

- The right of everyone to receive environmental information.
- The right to participate from an early stage in environmental decision making.
- The right to challenge in a court of law public decisions that have been made without respecting the two rights above or environmental law in general.
- The Council should ensure that the public are involved and consulted at all relevant stages of SEA production.

#### Kyoto Protocol to the UNFCCC (1997)

**A.10** The Kyoto Protocol **[See reference clxiii]** to the UNFCCC established the first policy that actively aims to reduce greenhouse gas emissions by industrialised countries.

The EPO Framework should include objectives to reduce greenhouse gas emissions and promote sustainable development.

#### UN Convention on Biological Diversity (1992)

**A.11** The Convention on Biological Diversity **[See reference clxiv]** is a multilateral treaty dedicated to promoting sustainable development signed by 150 government leaders at the 1992 Rio Earth Summit. The convention has three main goals: the conservation of biological diversity (or biodiversity); the sustainable use of its components; and the fair and equitable sharing of benefits arising from genetic resources. Its objective is to develop national strategies for the conservation and sustainable use of biological diversity, and it is often seen as the key document regarding sustainable development.

The SEA should reflect objectives protecting biodiversity and sustainable use of its components.

## European Convention on the Protection of the Archaeological Heritage (Valletta) (1992)

**A.12** Revision of the 1985 Granada Convention. Protection of the archaeological heritage, including any physical evidence of the human past that can be investigated archaeologically both on land and underwater. **See reference clxv**].

The EPO Framework should include objectives to protect archaeological heritage.

## Grenada Convention for the Protection of the Architectural Heritage of Europe (1985)

**A.13** The main purpose of the Convention **[See reference clxvi]** is to reinforce and promote policies for the conservation and enhancement of Europe's heritage. It also affirms the need for European solidarity with regard to heritage conservation and is designed to foster practical co-operation among the Parties.

The EPO Framework should include objectives to protect archaeological heritage.

### Bonn Convention on the Conservation of Migratory Species of Wild Animals (1979)

**A.14** The Convention **[See reference clxvii]** is an intergovernmental treaty under the United Nations Environment Programme. The aim is for contracting parties to work together to conserve terrestrial, marine and avian migratory species and their habitats (on a global scale) by providing strict protection for endangered migratory species. The overarching objectives set for the Parties are:

- Promote, co-operate in and support research relating to migratory species.
- Endeavour to provide immediate protection for migratory species included in Appendix I.
- Endeavour to conclude Agreements covering the conservation and management of migratory species included in Appendix II.
- The EPO Framework should include objectives to protect and enhance biodiversity.

## Bern Convention on European Wildlife and Natural Habitats (1979)

**A.15** The Convention on the Conservation of European Wildlife and Natural Habitats (the Bern Convention) [See reference clxviii] was adopted in Bern, Switzerland in 1979, and came into force in 1982. The principal aims of the Convention are to ensure conservation and protection of wild plant and animal species and their natural habitats (listed in Appendices I and II of the Convention), to increase cooperation between contracting parties, and to regulate the exploitation of those species (including migratory species) listed in Appendix III. To this end the Convention imposes legal obligations on contracting parties, protecting over 500 wild plant species and more than 1,000 wild animal species.

The EPO Framework should include objectives to protect and enhance biodiversity.

### Geneva Convention on Long-range Transboundary Air Pollution (1979)

**A.16** The 1979 Convention **[See reference clxix]** on Long-Range Transboundary Air Pollution was the first multilateral agreement addressing transboundary pollution. It created a regional framework applicable to Europe, north America, Russia and former Eastern Bloc countries for reducing transboundary air pollution and better understanding air pollution science.

■ The EPO Framework should include objectives to **protect air quality.** 

#### UNESCO World Heritage Convention (1972)

**A.17** The 1972 World Heritage Convention [See reference clxx] links together in a single document the concepts of nature conservation and the preservation

of cultural properties. The Convention recognizes the way in which people interact with nature, and the fundamental need to preserve the balance between the two.

**A.18** The Convention defines the kind of natural or cultural sites which can be considered for inscription on the World Heritage List. It also sets out the duties of States Parties in identifying potential sites and their role in protecting and preserving them. By signing the Convention, each country pledged to conserve not only the World Heritage sites situated on its territory, but also to protect its national heritage.

The EPO Framework should include objectives relating to the conservation and enhancement of cultural heritage and natural heritage.

## Ramsar Convention – Convention on Wetlands of International Importance (1971)

**A.19** To promote the conservation and wise use of all wetlands through local, regional and national actions and international co-operation, as a contribution towards achieving sustainable development throughout the world [See reference clxxi].

The EPO Framework should include objectives which aim to promote conservation and wise use of wetland areas.

# European – relevant policy and legislation

#### SEA Directive 2001

Provide for a high level of protection of the environment and contribute to the integration of environmental considerations into the preparation and adoption of plans and programmes with a view to promoting sustainable development [See reference clxxii].

Requirements of the SEA Directive will be met.

#### European Climate Law (2021)

The European Climate Law **[See reference clxxiii]** writes into law the goal set out in the European Green Deal for Europe to become climate neutral by 2050. The law also sets the intermediate target of reducing net greenhouse gas emissions by at least 55% by 2030, compared to 1990 levels.

The EPO Framework should include objectives to reducing GHG emissions and enhancing renewable energy production and energy efficiency.

## Renewable Energy Directive (2009, as amended in 2018)

**A.20** Directive EU 2009/28/EC (as amended by 2018/2001) [See reference clxxiv] on the promotion of the use of energy from renewable sources.

**A.21** The Renewable Energy Directive establishes an overall policy for the production and promotion of energy from renewable sources in the EU. It requires the EU to fulfil at least 32% of its total energy needs with renewable energy by 2030 and builds on the already achieved progress.

The EPO Framework should include objectives supporting the provision of renewable energy as part of new developments.

### Effort Sharing Regulation (2018)

**A.22** Regulation (EU) 2018/842 **[See reference clxxv]** on binding annual greenhouse gas emissions reductions by Member States from 2021 to 2030 contributing to climate action to meet commitments under the Paris Agreement and amending Regulation (EU) No 525/2013. The Effort Sharing Regulation establishes emissions reduction targets for the EU and for Member States for sectors not included in the EU ETS (such as transport, buildings, agriculture, waste).

The EPO Framework should include objectives relating to energy efficiency and emissions reduction.

### National Emission Reduction Commitments Directive (2016)

**A.23** Directive 2016/2284/EU **[See reference clxxvi]**. The NEC Directive sets 2020 and 2030 emission reduction commitments for five main air pollutants (NOx, NMVOCs, SO2, NH3 and PM2.5 as well as carbon monoxide (CO)): Ceilings from 2020-2029 - SO2 (65%); NOx (49%); NMVOCs (25%); NH3 (1%); and PM2.5 (18%). It also mandates the development of a National Air Pollution Control Programme (NAPCP) for each Member State.

The EPO Framework should include objectives relating to energy efficiency and emissions reduction.

#### Birds Directive (2009)

**A.24** Directive 2009/147/EC **[See reference clxxvii]** is a codified version of Directive 79/409/EEC as amended. The preservation, maintenance, and re-establishment of biotopes and habitats shall include the following measures:

- Creation of protected areas.
- Upkeep and management in accordance with the ecological needs of habitats inside and outside the protected zones.
- Re-establishment of destroyed biotopes.
- Creation of biotopes.
- The EPO Framework should include objectives relating to the protection and enhancement of habitats for protected bird species.

#### Air Quality Directive (2008)

**A.25** Directive 2008/50/EC **[See reference clxxviii]** on ambient air quality and cleaner air for Europe. Avoid, prevent and reduce harmful effects of ambient noise pollution on human health and the environment.

The EPO Framework should include objectives to maintain and enhance air quality.

#### Floods Directive (2007)

**A.26** Directive 2007/60/EC **[See reference clxxix]** on the assessment and management of flood risks. Establish a framework for the assessment and management of flood risks, aiming at the reduction of the adverse consequences for human health, the environment, cultural heritage and economic activity associated with floods.

The EPO Framework should include objectives that relate to flood management and reduction of risk.

#### Water Framework Directive (2000)

**A.27** Directive 2000/60/EC **[See reference clxxx]** establishing a framework for community action in the field of water policy. Protection of inland surface waters, transitional waters, coastal waters and groundwater.

The EPO Framework should include objectives to protect and minimise the impact on water quality.

#### Drinking Water Directive (1998)

**A.28** Directive 98/83/EC **[See reference clxxxi]** on the quality of water intended for human consumption. Protect human health from the adverse effects of any contamination of water intended for human consumption by ensuring that it is wholesome and clean.

The EPO Framework should include objectives to protect and enhance water quality.

#### Habitats Directive (1992)

**A.29** Directive 92/43/EEC **[See reference clxxxii]** on the conservation of natural habitats and of wild fauna and flora. Promote the maintenance of biodiversity taking account of economic, social, cultural and regional requirements. Conservation of natural habitats and maintain landscape features of importance to wildlife and fauna.

The EPO Framework should include objectives to protect and maintain the natural environment and important landscape features.

# European – relevant plans and programmes

## EU Eighth Environmental Action Programme (2020)

**A.30** The 8th Environment Action Programme **[See reference clxxxiii]** will guide European environmental policy until 2030. It aims to accelerate the transition to a climate-neutral, resource-efficient and regenerative economy. It recognises that human wellbeing and prosperity depend on the healthy ecosystems within which we operate. The EAP has six priority objectives:

- achieving the 2030 greenhouse gas emission reduction target and climate neutrality by 2050;
- enhancing adaptive capacity, strengthening resilience and reducing vulnerability to climate change;
- advancing towards a regenerative growth model, decoupling economic growth from resource use and environmental degradation, and accelerating the transition to a circular economy;
- pursuing a zero-pollution ambition, including for air, water and soil and protecting the health and well-being of Europeans;
- protecting, preserving and restoring biodiversity, and enhancing natural capital (notably air, water, soil, and forest, freshwater, wetland and marine ecosystems); and
- reducing environmental and climate pressures related to production and consumption (particularly in the areas of energy, industrial development, buildings and infrastructure, mobility and the food system).
- The EPO Framework should include objectives to protect and enhance the natural environment and promote energy efficiency.

#### 2030 Climate Target Plan (2020)

**A.31** This assessment **[See reference clxxxiv]** shows how all sectors of the economy and society can contribute to the EUs ambition of reducing greenhouse gases for the next 10 years and sets out policy actions required to achieve this. Its objectives include:

- Set a more ambitious and cost-effective path to achieving climate neutrality by 2050.
- Stimulate the creation of green jobs and continue the EU's track record of cutting greenhouse gas emissions whilst growing its economy.
- Encourage international partners to increase their ambition to limit the rise in global temperature to 1.5°C and avoid the most severe consequences of climate change.
- The EPO Framework should include objectives to reduce greenhouse gas emissions.

#### 2050 Long-Term Strategy (2020)

**A.32** The EU aims to be climate-neutral by 2050 – an economy with net-zero greenhouse gas emissions [See reference clxxxv]. This objective is at the heart of the European Green Deal and in line with the EU's commitment to global climate action under the Paris Agreement. EU Member States are required to develop national long-term strategies on how they plan to achieve the greenhouse gas emissions reductions needed to meet their commitments under the Paris Agreement and EU objectives.

The EPO Framework should include objectives to reduce greenhouse gas emissions.

#### EU Biodiversity Strategy for 2030 (2020)

The European Commission has adopted an ambitious new strategy to halt the loss of biodiversity and ecosystem services in the EU by 2020 [See reference clxxxvi]. The six targets cover:

- Full implementation of EU nature legislation to protect biodiversity
- Better protection for ecosystems, and more use of green infrastructure
- More sustainable agriculture and forestry
- Better management of fish stocks
- Tighter controls on invasive alien species
- A bigger EU contribution to averting global biodiversity loss.
- The EPO Framework should include objectives to value, protect and enhance biodiversity.

## Fit for 55 Package (2021) and European Green Deal (2019)

**A.33** The Fit for 55 Package **[See reference clxxxvii]**, published as part of the European Green Deal **[See reference clxxxviii]** in 2021, sets out a suite of legislative initiatives across various sections, including energy, transport and buildings, which are intended to keep Europe on track to deliver on its climate targets.

A.34 The European Green Deal provides an action plan to:

- Boost the efficient use of resources by moving to a clean, circular economy;
- Restore biodiversity and cut pollution.

A.35 The Deal aims to ensure:

- No net emissions of greenhouse gases by 2050;
- Economic growth decoupled from resource use; and
- No person and no place left behind.
- The EPO Framework should include objectives to promote efficient use of resources and protect and enhance the natural environment.

## European Spatial Development Perspective (1999)

Economic and social cohesion across the community. Conservation of natural resources and cultural heritage. Balanced competitiveness between different tiers of government [See reference clxxxix].

The EPO Framework should include objectives to conserve natural resources and cultural heritage.

# National – relevant policy and legislation

European Communities (Environmental Assessment of Certain Plans and Programmes) Regulations 2004 (S.I No. 435 of 2004) and European Communities (Environmental Assessment of Certain Plans and Programmes) (Amendment) Regulations 2011) (S.I. No. 200 of 2011)

**A.36** These Regulations carry into effect in Ireland Directive 2001/42/EC on the assessment of the effects of certain plans and programmes on the environment insofar as the Directive relates to plans and programmes in all of the sectors listed in article 3(2) of the Directive except land-use planning [See reference cxc] [See reference cxci].

- They concern the consideration of the likely significant effects on the environment of such plans and programmes.
- They prescribe procedures and contents of environmental reporting, monitoring and assessment in relation to all plans and programmes which are prepared for agriculture, forestry, fisheries, energy, industry, transport, waste management, water management, telecommunications and tourism.
- Aims to set the framework for future development consent of projects listed in Annexes I and II to the Environmental Impact Assessment Directive.
- Considers transboundary environmental effects in specified cases.

Requirements of the SEA Regulations will be met.

### The Wildlife Act 1976 and Wildlife (Amendment) Act 2000

**A.37** The main objectives of the Wildlife (Amendment) Act, 2000 [See reference cxcii] are to:

- provide a mechanism to give statutory protection to NHAs;
- provide for statutory protection for important geological and geomorphological sites, including fossil sites by designation as NHAs;
- improve some existing measures, and introduce new ones, to enhance the conservation of wildlife species and their habitats;
- enhance a number of existing controls in respect of hunting, which are designed to serve the interests of wildlife conservation;
- broaden the scope of the Wildlife Acts to include most species, including the majority of fish and aquatic invertebrate species which were excluded from the 1976 Act;
- introduce new provisions to enable regulation of the business of commercial shoot operators;
- ensure or strengthen compliance with international agreements and, in particular, enable Ireland to ratify the Convention on International Trade in Endangered Species (CITES) and the African-Eurasian Migratory Waterbirds Agreement (AEWA).
- increase substantially the level of fines for contravention of the Wildlife Acts and to allow for the imposition of prison sentences;
- provide mechanisms to allow the Minister to act independently of forestry legislation, for example, in relation to the acquisition of land by agreement;

- strengthen the provisions relating to the cutting of hedgerows during the critical bird-nesting period and include a requirement that hedgerows may only be cut during that period by public bodies, including local authorities, for reasons of public health or safety;
- strengthen the protective regime for Special Areas of Conservation (SACs) by removing any doubt that protection will in all cases apply from the time of notification of proposed sites;
- and give specific statutory recognition to the Minister's responsibilities in regard to promoting the conservation of biological diversity, in light of Ireland's commitment to the UN Convention on Biological Diversity.
- The EPO Framework should include objectives relating to the protection of wildlife.

### European Communities (Birds and Natural Habitats) Regulations 2011 (S.I. 477 of 2011 as amended)

**A.38** The European Communities (Birds and Natural Habitats Regulations 2011 (S. I. No. 477 of 2011) **[See reference cxciii]** transpose the Habitats Directive and the Birds Directive. Previously, the Birds and Habitats Directives had been transposed into Irish law through inter alia the Wildlife Act 1976 and the European Communities (Natural Habitats) Regulations, 1997. However, two judgments of the Court of Justice of the EU (CJEU) – notably cases C-418/04 and C-183/05 - found that Ireland had not adequately transposed the two Directives. Therefore, the 2011 Regulations consolidate the European Communities (Natural Habitats) Regulations 1997 to 2005 and the European Communities (Birds and Natural Habitats)(Control of Recreational Activities) Regulations 2010, as well as addressing transposition failures identified in CJEU judgments.

The EPO Framework should include objectives relating to the protection of birds and natural habitats.

### Climate Action and Low Carbon Development (Amendment) Act 2021

**A.39** The Act **[See reference cxciv]** commits the Government to transition to a climate resilient, biodiversity rich and climate neutral economy by 2050 and to thereby promote climate justice. The Act set targets for Ireland to deliver up to 80% of electricity from renewables and to reduce greenhouse gas emissions by 51% by 2030 and reach net-zero no later than 2050. The Act also introduces the following requirements:

- To make certain changes to the Climate Change Advisory Council.
- To provide for carbon budgets and a sectoral emissions ceiling to apply to different sectors of the economy.
- To provide for reporting by Ministers of the Government to a joint committee of the Houses of the Oireachtas.
- To provide for local authority climate action plans.
- To amend the Climate Action and Low Carbon Development Act 2015.
- To provide that local authorities shall, when making development plans, take account of their climate action plans and, for that purpose to amend the Planning and Development Act 2000.
- To extend the purposes for which moneys may be paid out of the Climate Action Fund and, for that purpose to amend the National Oil Reserves Agency Act 2007.
- The EPO Framework should include objectives relating to climate action including reducing greenhouse gas emissions and supporting renewable and low carbon development.

#### Town Centre First Policy (2022)

**15.6** The Town Centre First Policy **[See reference** cxcv] seeks to target resources towards towns. It sets out a range of actions which collectively will create the framework required to help build sustainable vibrant town centres. The Town Centre First Policy supports providing *"a mix of housing typologies and tenures to cater for diverse communities in terms of age, income and mobility".* Investment programmes, including the Croí Cónaithe Fund and Urban Regeneration and Development Fund, support a proactive approach to rejuvenating towns and villages in Ireland.

The EPO Framework should include objectives reflecting the objectives of the Town Centre First Policy.

#### National Sustainable Mobility Policy (2022)

**15.7** The Policy **[See reference** cxcvi] sets out a strategic framework to 2030 for active travel (walking and cycling) and public transport journeys to help Ireland meet its climate obligations. It is accompanied by an action plan to 2025 which contains actions to improve and expand sustainable mobility options across the country by providing safe, green, accessible and efficient alternatives to car journeys. It also includes demand management and behavioural change measures to manage daily travel demand more efficiently and to reduce the journeys taken by private car.

The EPO Framework should includes objectives relating to the reduction in greenhouse gas emissions and encouraging a modal shift to sustainable modes of transport.

### Project Ireland 2040 National Planning Framework (2018)

**A.40** National Planning Framework **[See reference cxcvii]** guides high-level strategic planning and development for the country over the next 20+ years. The key objectives of the Framework are to:

- Guide the future development of Ireland, taking into account a projected 1 million increase in our population, the need to create 660,000 additional jobs to achieve full employment and a need for 550,000 more homes by 2040;
- Enable people to live closer to where they work, moving away from the current unsustainable trends of increased commuting;
- Regenerate rural Ireland by promoting environmentally sustainable growth patterns;
- Plan for and implement a better distribution of regional growth, in terms of jobs and prosperity;
- Transform settlements of all sizes through imaginative urban regeneration and bring life / jobs back into cities, towns and villages;
- Co-ordinate delivery of infrastructure and services in tandem with growth, through joined-up NPF/National Investment Plan and consistent sectoral plans, which will help to manage this growth and tackle congestion and quality of life issues in Dublin and elsewhere.
- The EPO Framework should include objectives to sustainably guide development.

### Programme for Government: Our Shared Future (2020)

**A.41** The Programme for Government **[See reference cxcviii]** sets out actions over the next five years with an objective to positively contribute towards a wider global response to the post-COVID recovery is shaped and become an exemplar in decarbonising of the economy.

The EPO Framework should include objectives reflecting the objectives of the Programme for Government.

### National Adaptation Framework (2018) and Sectoral Adaptation Plans (various years)

**A.42** National Adaptation Framework **[See reference cxcix]** was published in 2018 and it sets out the national strategy to reduce the vulnerability of the country to the negative effects of climate change and to avail of positive impacts.

**A.43** Building on the measures outlined in the National Adaptation Framework, the Government has prepared 12 Sectoral Adaptation Plans, including one for Transport Infrastructure.

The EPO Framework should include objectives relating to climate adaptation.

### National – relevant plans

## Housing for All Housing Delivery Action Plan 2022-2026 (2022)

**A.44** Housing for All – a New Housing Plan for Ireland **[See reference** cc] requires each Local Authority to prepare a plan on how it will deliver on its social housing targets for the period 2022 to 2026. Longford's Housing for All Housing Delivery Action Plan **[See reference** cci] sets out details of both social and affordable housing delivery as appropriate over the period 2022-2026, in line with targets set under Housing for All, and has been developed having regard to the National Planning Framework (NPF), the County Development Plan (CDP) 2022 – 2028, the Longford Traveller Accommodation Programme 2019 – 2024, the Longford Strategic Plan for Housing Disabled People, and the Annual Social Housing Needs Assessment (SHNA).

The EPO Framework should include objectives that support the provision of new and affordable housing to meet the identified needs of the whole community and provide housing of a suitable mix and type.

#### Climate Action Plan 2023

**A.45** The **Climate Action Plan 2023 [See reference ccii]** charts a course to reduce greenhouse gas emissions to meet our commitments to a 51% reduction in emissions by 2030 and to reach net zero no later than 2050. There are numerous actions in the Climate Action Plan, classified into several topic areas: governance, a just transition, citizen engagement, the public sector, carbon prices, electricity, industry, the built environment, transport, agriculture, land use / land use change / forestry, the marine environment, the circular economy, and international climate action.

The EPO Framework should include objectives relating to mitigation of and adaptation to climate change.

### Ireland's fourth Draft National Biodiversity Action Plan (2022)

**15.8** The draft Biodiversity Action Plan **[See reference** cciii] sets out objectives and actions for the conservation and restoration of biodiversity in Ireland. The Draft Plan sets the national biodiversity agenda for the period 2023-2027 and aims to deliver the transformative changes required to the ways in which we value and protect nature.

The EPO Framework should include objectives relating to the protection and restoration of biodiversity.

## Draft River Basin Management Plan for Ireland (RBMP) 2022-2027 (2022)

**15.9** The Draft RBMP **[See reference** cciv] sets out a programme of measures, to protect and where necessary restore bodies of water in Ireland, building on progress under the previous plan. It sets out the environmental improvements to be delivered during a river basin planning cycle, including water quality objectives and a programme of measures to achieve those objectives. The Draft Plan is currently undergoing consultation.

The EPO Framework should include objectives to protect and minimise the impact on water quality.

## Housing for All – a New Housing Plan for Ireland (2021)

**A.46** The Housing for All – a New Housing Plan for Ireland **[See reference** ccv] is the Government's housing plan to 2030. The Government's vision for the housing system over the longer term is to achieve a steady supply of housing in the right locations with economic, social and environmental sustainability built into the system. It is estimated that Ireland will need an average of 33,000 new homes to be provided each year from 2021 to 2030. It outlines the following initiatives to support housing in towns and villages:

- New guidance on the preparation of County Development Plans to ensure appropriate zoning and density levels.
- A new Croí Cónaithe Fund to service sites and refurbish vacant properties in regional towns and villages.
- A new Compulsory Purchase Order (CPO) Programme to tackle vacancy levels in towns and villages.
- The EPO Framework should include objectives that reflect the objectives of the Housing Plan for Ireland.

### Heritage Ireland 2030 (2021)

**A.47** Heritage Ireland 2030**[See reference ccvi]** is Ireland's new national heritage plan. It sets out values, principles, strategic priorities to guide and inform the heritage sector over the next decade.

The EPO Framework should include objectives to protect cultural and natural heritage assets.

### National Clean Air Strategy (in preparation) and Cleaning our Air: Public Consultation to inform the development of a National Clean Air Strategy (2017)

**A.48** This consultation document **[See reference ccvii]** aims to inform the development of a national clean air strategy in order to address the challenges and impacts of air pollution. It provides a background to the national, EU and international approaches to improving air quality and seeks to set out the main sectoral issues in relation to air quality which are of relevance, and for which further actions could be considered in a national clean air strategy. The main issues are identified, based on the overall importance of the emission sources, the consequential public exposure to air pollution, and the resulting health and environment impacts.

The EPO Framework should include objectives to maintain and enhance air quality.

#### National Landscape Strategy 2015-2020 (2015)

**A.49** The National Landscape Strategy **[See reference ccviii]** was introduced in 2020 and it is used to ensure compliance with the European Landscape Convention and to establish principles for protecting and enhancing it while positively managing its change. It is a high-level policy framework to achieve balance between the protection, management and planning of the landscape by way of supporting actions. The key objectives of the Strategy include:

- implement the European Landscape Convention by integrating landscape into our approach to sustainable development;
- establish and embed a public process of gathering, sharing and interpreting scientific, technical and cultural information in order to carry out evidence-based identification and description of the character, resources and processes of the landscape;

- provide a policy framework, which will put in place measures at national, sectoral - including agriculture, tourism, energy, transport and marine - and local level, together with civil society, to protect, manage and properly plan through high quality design for the sustainable stewardship of our landscape;
- ensure that we take advantage of opportunities to implement policies relating to landscape use that are complementary and mutually reinforcing and that conflicting policy objectives are avoided in as far as possible.
- The EPO Framework should include objectives relating to landscape management and protection.

#### Healthy Ireland Framework (2013)

A.50 Healthy Ireland Framework [See reference ccix] was launched in 2013 as a strategic framework to improve the health and well-being of the nation. The Framework and associated Healthy Ireland Strategic Action Plan 2021-2025 [See reference ccx] supports reduction of health inequalities, improved access to services and the development of healthy living environments.

The EPO Framework should include objectives that relate to creating a healthy living environment and encouraging healthy lifestyles.

### **Regional and local – relevant plans**

The Regional Spatial and Economic Strategy (RSES) for the Eastern and Midlands Region 2019-2031 (2019)

**A.51** The RSES **[See reference ccxi]** sets out the framework to direct future growth in the Eastern and Midlands Region over a decade. Its aim is *"to create a sustainable and competitive Region that supports the health and wellbeing of our people and places, from urban to rural, with access to quality housing, travel and employment for all" (p.6). It is underpinned by three principles, which are:* 

- Healthy placemaking: to promote people's quality of life through the creation of healthy and attractive places to live, work, visit, invest and study in.
- Climate action: the need to enhance climate resilience and to accelerate a transition to a low carbon society recognising the role of natural capital and ecosystem services in achieving this; and
- Economic opportunity: to create the right conditions and opportunities for the Region to realise sustainable economic growth and quality jobs that ensure a good living standard for all.
- The EPO Framework should include objectives that align with the RSES for the Eastern and Midlands Region.

## Longford County Development Plan 2021-2027 (2021)

**A.52** The Longford County Development Plan **[See reference ccxii]** sets out the planning policies and objective for the sustainable development of the County. The County Development Plan sets out a number of County Policy

Objectives (CPOs) relating to climate change, settlement strategies, transport, infrastructure, energy and communications, regeneration, placemaking, economic development, the rural economy, tourism, cultural heritage, the natural environment, green infrastructure, landscape character and development management standards. Many CPOs are relevant to Longford Town however CPOs which are specific to Longford Town are set out below:

- Support the role and function of Longford Town as the principal economic driver and focus of investment for the county (i.e. a 'Key Town' as identified by the RSES) (CPO 4.7 – 4.9).
- Support and prioritise regeneration opportunities in Longford Town including enhanced accessibility and sustainable mobility; town centre improvements; developing the town as a tourism hub; regeneration at the River Camlin, the Camlin Quarter, the Ballyminion area; improved linkages; and wider regeneration (CPOs 6.62 – 6.80).
- Promote regional-scale employment in the Primary Economic Growth Centre of Longford Town and promote the town's role as a key hub for employment, enterprise, tourism and innovation (CPOs 8.26 – 8.33).
- Improve the retail and high-street environment of Longford Town (CPOs 8.76 – 8.79).
- Protect the character of the Architectural Conservation Area in Longford Town (CPOs 11.27 – 11.29).
- Encourage a residential density of 35-40 units/ha in Longford town centre (CPO 16.17).
- The EPO Framework should include objectives that align with the Longford CDP.

# Longford Local Economic and Community Plan (LECP)

A.53 The current Longford Local Economic and Community Plan [See reference ccxiii] sets out, for a six-year period, the objectives and actions

needed to promote and support both the economic and community development of County Longford. The vision for the County Longford is for a *'regenerated economically sustainable County which values equality of opportunity, excellent quality of life, collaborative community and rural development, sense of place and where the wellbeing of all residents and future generations is central to everything we do'.* Longford Council and the Longford Local Community Development Committee are currently preparing the **Longford Local Economic and Community Plan (LECP) 2023-2029**, which will set out, for a six-year period, the objectives and actions needed to promote and support both the economic and community development of the County Longford.

The EPO Framework should include objectives that align with the Longford LECP.

## Longford Town Local Transport Plan (in preparation)

**A.54** The Longford Town LTP is currently being prepared which aims to establish a strategic framework for the future development of transport infrastructure within Longford Town and its environs.

The EPO Framework should include objectives that align with the objectives of the Longford Town LTP and encourage a modal shift to sustainable modes of transport.

# Active Travel Strategy for County Longford (in preparation)

**A.55** An Active Travel Strategy for County Longford is currently in preparation. The aim of the Active Travel Strategy is to establish a strategic framework for the future development of active travel in County Longford and to support Longford County Council's ambition to *"establish Longford as a pioneering*  county for active travel" by "making active travel an attractive and realistic choice for short journeys".

The EPO Framework should include objectives to encourage a modal shift to sustainable modes of transport.

## Camlin Quarter Urban Design Framework (2019)

**A.56** The Camlin Quarter Urban Design Framework **[See reference** ccxiv] provides a guide to the enhancements and development of the Camlin Quarter as a *'connected, competitive, creative and caring environment in the historical heartland of Longford Town'*. It sets out the vision, context and considerations, key objectives and urban design response for the regeneration of the area which has been identified by the County Longford Development Plan as a strategic regeneration site.

The EPO Framework should include objectives that align with the Camlin Quarter Urban Design Framework.

### Longford Climate Adaptation Strategy (2019)

**A.57** This Strategy **[See reference ccxv]** sets out the main challenges for Ireland and for Longford in relation to climate change. It sets out the adaptation goals, objectives and actions for the County and a number of actions to meet these objectives.

The EPO Framework should include objectives relating to climate adaptation.

# Longford Traveller Accommodation Programme 2019 – 2024 (2019)

**A.58** Longford County Council, under the provisions of the Housing (Traveller Accommodation) Act 1998, is required to prepare and adopt a new Traveller Accommodation Programme for the five-year period 1st January 2019 to 31<sup>st</sup> December 2024 **[See reference** ccxvi]. The assessment of Traveller accommodation need / projected need identifies that there is a need of 108 units of accommodation to be provided over the five-year programme to cater for the existing demand and projected demand.

The EPO Framework should include objectives that support the provision of housing that meets the identified needs of the whole community.

## Longford Strategic Plan for Housing People with a Disability (2018)

**A.59** Longford County Council's Housing Disability Strategy **[See reference** ccxvii] core goal is to meet the identified housing needs of people with disabilities locally. It addresses the needs of those with a disability through direct provision of Local Authority Housing, works in collaboration with Approved Housing Bodies and the provision of adaptation grants. The vision of the Strategy is to facilitate access, for people with disabilities, to the appropriate range of housing and related support services, delivered in an integrated and sustainable manner, which promotes equality of opportunity, individual choice, and independent living.

The EPO Framework should include objectives that support the provision of housing that meets the identified needs of the whole community.

### Longford Noise Action Plan 2018 – 2023 (2018)

**A.60** The Longford Noise Action Plan **[See reference** ccxviii] has been prepared in accordance with the requirements of the EU Directive 2002/49/EC – Environmental Noise Directive, transposed into Irish Law by the Environmental Noise Regulations. The plan has been prepared to address environmental noise from major roads within County Longford. It sets out related legislation and guidance, a description of the area and noise mapping, mitigation and protection measures, and a plan of key actions.

The EPO Framework should include objectives relating to preventing and reducing noise pollution.

### County Longford Tourism Strategy 2023-2027

A.61 The recently published **County Longford Tourism Strategy [See reference** ccxix] sets out a strategy for sustainable tourism in the county based around culture, heritage, landscape, outdoor recreation and adventure. It sets the vision for Longford to become *"a year-round sustainable tourism destination providing authentic community and eco-tourism experiences, encouraging visitors to embrace slow tourism and grounded in respect for its natural and heritage assets that are protected for future generations".* 

The EPO Framework should include objectives that align with the County Longford Tourism Strategy.

## Appendix B

## Consultation submissions/observations

## **Environmental Protection Agency**

#### Available guidance and resources

B.1 Our website contains various SEA resources and guidance, including:

- SEA process guidance and checklists.
- Inventory of spatial datasets relevant to SEA.
- Topic specific SEA guidance (including Good practice note on Cumulative Effects Assessment (EPA, 2020), Guidance on SEA Statements and Monitoring (EPA, 2020), Integrating climatic factors into SEA (EPA, 2019), Developing and Assessing Alternatives in SEA (EPA, 2015), and Integrated Biodiversity Impact Assessment (EPA, 2012)).

**B.2** These guidance notes and other resources can be accessed at: <u>https://www.epa.ie/ourservices/monitoring--assessment/assessment/strategic-environmentalassessment/sea-topic-and-sector-specific-guidance-/</u>

### Environmental Sensitivity Mapping (ESM) Webtool

**B.3** The ESM Webtool is a decision support tool to assist SEA and planning processes in Ireland. The tool brings together over 100 datasets and allows users to explore environmental considerations within a particular area and create plan-specific environmental sensitivity maps. These maps can help planners anticipate potential landuse conflicts and help identify suitable

development locations, while also protecting the environment. The ESM Webtool is available at <u>www.enviromap.ie</u>.

#### **EPA SEA GIS Search and Reporting Webtool**

**B.4** Our SEA GIS Search and Reporting Webtool is publicly available through EPA Maps at <u>https://gis.epa.ie/EPAMaps/SEA</u> It allows public authorities to produce an indicative report on key aspects of the environment in a specific geographic area. It is intended to assist public authorities in SEA screening and scoping exercises.

#### **EPA WFD** Application

**B.5** Our WFD Application provides a single point of access to water quality and catchment data from the national WFD monitoring programme. The Application is available via www.catchments.ie.

#### **EPA AA Geotool**

**B.6** Our AA GeoTool application has been developed in partnership with the NPWS. It allows users to select a location, specify a search area and gather available information for each European Site within the area. It is also available through EPA <u>https://gis.epa.ie/EPAMaps/AAGeoTool</u>

## State of the Environment Report – Ireland's Environment 2020

**B.7** In preparing the Plan and SEA, the recommendations, key issues and challenges described within our State of the Environment Report Ireland's Environment – An Assessment 2020 (EPA, 2020) should be considered, as

relevant and appropriate to the Plan. This should also be taken into account, in preparing the Plan and SEA.

### LUC response

Noted with thanks. The guidance documents on the EPA website, tools available and the State of the Environment Report will be used during the overall SEA process and during preparation of the Scoping and Environmental Reports.

## Transition to a low carbon climate resilient economy and society

**B.8** The plan should ensure that it aligns with national commitments on climate change mitigation and adaptation, as well as relevant sectoral, regional and local adaptation plans.

### LUC response

Noted. The EPO framework contains EPOs which address climate change mitigation and adaptation which will be used to assess the Local Area Plan, including EPO 3: Energy and climate change mitigation and EPO 4: Flood risk and climate change adaptation.

Relevant sectoral, regional and local adaptation plans will be included in the policy review, which will be used to inform the SEA process.

### **Environmental Authorities**

B.9 Under the SEA Regulations, you should consult with:

- Environmental Protection Agency;
- Minister for Housing, Local Government and Heritage;
- Minster for Environment, Climate and Communications, and
- Minister for Agriculture, Food and the Marine.
- any adjoining planning authority whose area is contiguous to the area of a planning authority which prepared a draft plan, proposed variation or local area plan.

### LUC response

In accordance with the SEA Regulations, the report has been issued to the outlined statutory consultees as well as any adjoining planning authority whose area is contiguous to the area of the planning authority which is preparing the plan should also be notified of the SEA. Therefore, this report has also been issued to the adjoining local authorities of Cavan, Leitrim, Roscommon and Westmeath for their consideration. Environmental Authorities and adjoining planning authorities will also be consulted as part of the public consultation on the Environmental Report.

## **Geological Survey Ireland**

**B.10** We provide independent geological information and advice and gather various data for that purpose. We recommend using these various data sets, when conducting the EIAR, SEA, planning and scoping processes. Use of our

#### References

data or maps should be attributed correctly to 'Geological Survey Ireland'. Please see our website for data availability.

**B.11** We are pleased to see use of our Geoheritage, Bedrock, Subsoils and Public Supply Source Protection Areas maps and datasets within the draft Longford LAP SEA Draft Report.

#### Geohertiage

**B.12** We welcome the inclusion of the St Mel's Cathedral County Geological Site in Environmental Protection Objective 'EPO 6: Soil', to 'Conserve and enhance Longford's soil resources and geological sites'.

#### Groundwater

**B.13** We are pleased to see the inclusion of groundwater in Environmental Protection Objective 'EPO 7: Water', to 'Preserve and enhance the quality and quantity of waterbodies and groundwater'.

### LUC response

Noted with thanks. The datasets will be used when conducting the SEA of the Longford LAP.

## References

- 1 SEA Directive 2001/42/EC
- 2 <u>S.I. No. 435 of 2004</u>
- 3 <u>S.I. No. 200 of 2011</u>
- 4 <u>S.I. No. 436 of 2004</u>
- 5 <u>S.I. No. 201 of 2011</u>
- 6 Longford County Council (2021) Longford CDP Volume I: Written Statement [online] Available at: <u>https://www.longfordcoco.ie/services/planning/longford-countydevelopment-plan-2021-</u> 2027/#:~:text=The%20County%20Development%20Plan%20is,Regulation <u>s%202001%20(as%20amended)</u>
- 7 LCC (2021) Longford CDP Volume II: Appendix. [online] Available at: <u>https://www.longfordcoco.ie/services/planning/longford-county-</u> <u>development-plan-2021-2027/volume-2-appendices-compressed.pdf</u>
- 8 Biodiversity, Flora and Fauna; Population and Human Health; Climatic Factors; Air; Soil; Water; Cultural Heritage including Architectural and Archaeological Heritage; Landscape; Material Assets.
- 9 EPA (2022) Strategic Environmental Assessment (SEA) Pack. Available at: <u>https://www.epa.ie/publications/monitoring--</u> assessment/assessment/strategic-environmental-assessment/SEA-Pack-2022.pdf
- 10 EPA (2022) SEA Spatial Information Sources Inventory. Available at: <u>https://www.epa.ie/publications/monitoring--</u> <u>assessment/assessment/strategic-environmental-assessment/sea-spatial-</u> <u>information-sources-inventory-.php</u>
- 11 EPA (2021) Good Practice Guidance on SEA Screening. Available at: <u>https://www.epa.ie/publications/monitoring--</u> <u>assessment/assessment/strategic-environmental-</u> <u>assessment/SEA\_Screening\_GoodPractice\_2021.pdf</u>

- 12 EPA (2020) Good Practice Guidance on Cumulative Effect Assessment in SEA. Available at: <u>https://www.epa.ie/publications/monitoring--</u> <u>assessment/assessment/strategic-environmental-assessment/EPA-Good-</u> <u>Practice-Guidelines-SEA.pdf</u>
- 13 EPA (2020) Guidance on SEA Statements and Monitoring. Available at: <u>https://www.epa.ie/publications/monitoring--</u> <u>assessment/assessment/strategic-environmental-</u> <u>assessment/EPA\_Guidance\_web.pdf</u>
- 14 EPA (2020) Second Review of SEA Effectiveness in Ireland. Available at: <u>https://www.epa.ie/publications/monitoring--</u> <u>assessment/assessment/strategic-environmental-assessment/EPA-RR-</u> <u>306\_web.pdf</u>
- 15 EPA (2019) Integrating Climate Change into Strategic Environmental Assessment in Ireland - A Guidance Note. Available at: <u>https://www.epa.ie/publications/monitoring--</u> <u>assessment/assessment/strategic-environmental-assessment/EPA-SEA-</u> <u>Climatic-Factors-Guidance-Note.pdf</u>
- 16 EPA (2017) GISEA Manual Improving the Evidence Base in SEA. Available at: <u>https://www.epa.ie/publications/monitoring--</u> <u>assessment/assessment/strategic-environmental-assessment/EPA-GISEA\_web.pdf</u>
- 17 EPA (2015) Developing and Assessing Alternatives in Strategic Environmental Assessment – Good Practice Guidance. Available at: <u>https://www.epa.ie/publications/monitoring--</u> <u>assessment/assessment/strategic-environmental-assessment/SEA-</u> <u>Alternatives-157-Published\_web.pdf</u>
- 18 EPA (2013) Integrating Biodiversity Impact Assessment: Streamlining AA, SEA and EIA Processes – Practitioner's Manual. Available at: <u>https://www.epa.ie/publications/research/biodiversity/Integrated-</u> <u>Biodoversity-Impact-Assessment---Streamlining-AA,-SEA-and-EIA-</u> <u>Processes---Practicioner's-Manual.pdf</u>
- **19** EPA (2013) SEA Process Checklist Consultation Draft. Available at: <u>https://www.epa.ie/publications/monitoring--</u>

assessment/assessment/strategic-environmental-assessment/SEA-Process-Checklist.pdf

- 20 Department of Housing, Local Government and Heritage (2004) Implementation of SEA Directive (2001/42/EC). Assessment of Certain Plans and Programmes on the Environment. Guidelines for Regional Planning Authorities.
- 21 EPA (2003) Development of Strategic Environmental Assessment (SEA) Methodologies for Plans and Programmes in Ireland. Synthesis Report. Available at: <u>https://www.epa.ie/publications/monitoring--</u> <u>assessment/assessment/strategic-environmental-</u> <u>assessment/EPA\_development\_methodology\_SEA\_synthesis\_report.pdf</u>
- 22 EPA (2012) SEA Effectiveness Review in Ireland. Available at: <u>https://www.epa.ie/publications/monitoring--assessment/assessment/sea-</u> <u>effectiveness-review-in-ireland---action-plan-2012-16.php</u>
- 23 EPA (2020) Second Review of SEA Effectiveness in Ireland. Available at: <u>https://www.epa.ie/publications/monitoring--</u> <u>assessment/assessment/strategic-environmental-assessment/EPA-RR-</u> <u>306\_web.pdf</u>
- 24 Directive 92/43/EEC of the European Parliament the Habitats Directive. Available at : <u>https://ec.europa.eu/environment/nature/legislation/habitatsdirective/index</u> <u>\_en.htm</u>
- S.I. No. 477/2011 European Communities (Birds and Natural Habitats) Regulations 2011. Available at: <u>https://www.irishstatutebook.ie/eli/2011/si/477/made/en/print</u>
- 26 S.I. No. 293 of 2021. European Union (Birds and Natural Habitats) (Amendment) Regulations 2021. Available at: <u>https://www.irishstatutebook.ie/eli/2021/si/293/made/en/pdf</u>
- 27 Government of Ireland. Planning and Development Act, 2000. Available at: https://www.irishstatutebook.ie/eli/2000/act/30/enacted/en/html
- 28 Department of the Environment, Heritage and Local Government and Office of Public Works (2009) The Planning System and Flood Risk Management Guidelines for Planning Authorities (pdf). Available at:

https://www.opr.ie/wp-content/uploads/2019/08/2009-Planning-System-Flood-Risk-Mgmt-1.pdf

- 29 Department of Environment, Community and Local Government (2014). Circular PL2/2014: Flood Guidelines.
- 30 Directive 2001/42/EC of the European Parliament the SEA Directive <u>https://eur-lex.europa.eu/legal-</u> content/EN/ALL/?uri=CELEX%3A32001L0042
- 31 Directive 92/43/EEC The Habitats Directive European Commission. Available at: <u>https://ec.europa.eu/environment/nature/legislation/habitatsdirective/index\_en.htm</u>
- 32 United Nations Department of Economic and Social Affairs (2015) The 2030 Agenda for Sustainable Development. [Online] Available at: <u>https://sdgs.un.org/2030agenda</u>
- 33 Directive 2008/50/EC of the European Parliament The Air Quality Directive. Available at: <u>https://eur-lex.europa.eu/legal-</u> <u>content/en/ALL/?uri=CELEX:32008L0050</u>
- 34 Directive 2000/60/EC of the European Parliament Water Framework Directive. Available at: <u>https://ec.europa.eu/environment/water/waterframework/index\_en.html</u>
- 35 Directive 2009/147/EC of the European Parliament Birds Directive <u>https://eur-lex.europa.eu/legal-content/EN/TXT/?uri=CELEX:32009L0147</u>
- 36 Government of Ireland (2019) Project Ireland 2040 National Planning Framework [online] Available at: <u>https://npf.ie/wp-content/uploads/Project-Ireland-2040-NPF.pdf</u>
- **37** Government of Ireland (2021) National development Plan 2021-2030 (online) Available at: <u>https://www.gov.ie/en/publication/774e2-national-development-plan-2021-2030/</u>
- 38 Department of Rural and Community Development (2022) Town Centre First: A Policy Approach for Irish Towns (online) Available at: <u>https://www.gov.ie/en/publication/473d3-town-centre-first-policy/</u>

- **39** Government of Ireland (2021) Housing for All a New Housing Plan for Ireland [pdf] Available at: <u>https://www.gov.ie/en/publication/ef5ec-housing-for-all-a-new-housing-plan-for-ireland/</u>
- 40 Department of the Environment, Climate and Communications (2022) Climate Action Plan 2023 [online] Available at: https://www.gov.ie/en/publication/7bd8c-climate-action-plan-2023/
- 41 Department of Housing, Local Government and Heritage (2009) Sustainable Residential Developments in Urban Areas [online] Available at: <u>https://www.gov.ie/en/publication/a9965-sustainable-residential-</u> <u>developments-in-urban-areas-guidelines-for-planning-authorities/</u>
- Government of Ireland (2015) National Landscape Strategy for Ireland
   2015 2025 (pdf) Available at: <a href="https://assets.gov.ie/95852/388d4758-50c1-42bd-9adc-0bdfe1291765.pdf">https://assets.gov.ie/95852/388d4758-50c1-42bd-9adc-0bdfe1291765.pdf</a>
- 43 Department of Housing, Local Government and Heritage (2022) Ireland's 4th National Biodiversity Action Plan. Draft for Public Consultation (online) Available at: <u>https://www.gov.ie/en/consultation/1566c-public-consultationon-irelands-4th-national-biodiversity-action-plan/</u>
- 44 Government of Ireland (2021) Heritage Ireland 2030 (online) Available at: https://www.gov.ie/en/publication/778b8-heritage-ireland-2030/
- 45 Government of Ireland (2017) Cleaning Our Air: Public Consultation to inform the development of a National Clean Air Strategy (pdf) Available at: https://assets.gov.ie/94852/74f00e21-439b-4aa1-9ef8-88399d8b0458.pdf
- **46** Government of Ireland (2022) National Sustainable Mobility Policy (pdf) Available at: <u>https://www.gov.ie/en/publication/848df-national-sustainable-mobility-policy/#</u>
- **47** HSE (2013) Healthy Ireland Framework 2013-2025 [online] Available at: <u>https://www.hse.ie/eng/services/publications/corporate/hienglish.pdf</u>
- 48 Government of Ireland (2021) Healthy Ireland Strategic Action Plan 2021-2025 [online] Available at: <u>https://www.gov.ie/en/publication/441c8-</u> <u>healthy-ireland-strategic-action-plan-2021-2025/</u>
- **49** Eastern and Midland Regional Assembly (2019) Regional Spatial and Economic Strategy 2019-2031 [online] Available at:

https://emra.ie/dubh/wpcontent/uploads/2020/05/EMRA\_RSES\_1.4.5web.pdf

- 50 LCC (2021) Longford County Development Plan 2021-2027 [online] Available at: <u>https://www.longfordcoco.ie/services/planning/longford-</u> <u>county-development-plan-2021-2027/volume-1-written-statement-</u> <u>compressed.pdf</u>
- 51 Longford County Council (2019) Camlin Quarter Urban Design Framework [pdf] Available at: <u>https://www.longfordcoco.ie/services/regeneration/camlin-quarter-master-plan/camlin-quarter-urban-design-report.pdf</u>
- 52 Biodiversity Information System for Europe [online] Available at: https://biodiversity.europa.eu/topics/ecosystem-services
- 53 National Parks and Wildlife Service. Protected Sites in Ireland [online]. Available at: <u>https://www.npws.ie/protected-sites</u>
- 54 National Parks and Wildlife Service. Protected Sites in Ireland [online]. Available at: <u>https://www.npws.ie/protected-sites</u>
- 55 National Parks and Wildlife Service. Protected Sites in Ireland [online]. Available at: <u>https://www.npws.ie/protected-sites</u>
- 56 National Parks and Wildlife Service. Protected Sites in Ireland [online]. Available at: <u>https://www.npws.ie/protected-sites</u>
- 57 Perrin, P.M. & Daly, O.H. (2010) A provisional inventory of ancient and long-established woodland in Ireland. Irish Wildlife Manuals, No. 46. National Parks and Wildlife Service, Department of the Environment, Heritage and Local Government, Dublin, Ireland. [online map] Available at: <u>https://dahg.maps.arcgis.com/apps/webappviewer/index.html?id=e6da11a</u> 2a9804664a428315bcd105260
- 58 Foss, Gallagher and Crushell (2019) County Longford Wetlands Field Survey 2019 [online] Available at: <u>https://www.longfordlibrary.ie/heritage/projects/longford-wetlands-heritage-project/longford-wetlands-survey-2019-report.pdf</u>

- 59 Foulkes, N. (2006) County Longford Hedgerow Survey Report. [online] Available at: <u>https://hedgelaying.ie/wp-content/uploads/2019/11/County-Longford-Hedgerow-Survey-Report.pdf</u>
- 60 Department of Culture, Heritage and the Gaeltacht (2017) National Biodiversity Action Plan [online] Available at: <u>https://www.npws.ie/sites/default/files/publications/pdf/National%20Biodive</u> <u>rsity%20Action%20Plan%20English.pdf</u>
- 61 Longford County Council (2013) Mid Shannon Wilderness Park. [online] Available at: <u>https://www.longfordcoco.ie/services/planning/previous-</u> <u>plans-county-town-local-area-/development-plan-2015-</u> 2021/annexes/annex-6-mid-shannon-wilderness-park-plan.pdf</u>
- 62 Central Statistics Office (2022) Census of Population 2022 Preliminary Results (online) Available at: <u>https://www.cso.ie/en/releasesandpublications/ep/p-</u> <u>cpr/censusofpopulation2022-preliminaryresults/geographicchanges/</u>
- 63 Longford County Council (2021) Longford County Development Plan 2021-2027: Chapter 2 County Profile [online] Available at: <u>https://www.longfordcoco.ie/services/planning/longford-county-</u> <u>development-plan-2021-2027/volume-1-written-statement-compressed.pdf</u>
- 64 Central Statistics Office (2022) Preliminary Actual and Percentage Change in Population from 1926 to 2022 [online] Available at: <u>https://data.cso.ie/</u>
- 65 Census (2016) Average Age of Population 2011-2016 [online] Available at: https://data.cso.ie/
- 66 Government of Ireland (2018) Implementation Roadmap for the National Planning Framework [pdf] Available at: <u>https://npf.ie/wp-</u> content/uploads/NPF-Implementation-Roadmap.pdf
- 67 Longford County Council (2021) Longford County Development Plan 2021-2027 [online] Available at: <u>https://www.longfordcoco.ie/services/planning/longford-county-</u> <u>development-plan-2021-2027/volume-1-written-statement-compressed.pdf</u>
- 68 Central Statistics Office (2022) Preliminary Actual and Percentage Change in Population from 1926 to 2022 [online] Available at: <u>https://data.cso.ie/</u>

- 69 At the time of writing, the 2022 Census figures are the preliminary figures from June 2022 and are subject to change, for example, the population increase in Longford may be reduced once 'not normally resident' population is stripped out as the high population increase may be attributable to people staying at Centre Parcs.
- 70 Census (2022) Census of Population 2022 preliminary results housing [online] Available at: <u>https://www.cso.ie/en/releasesandpublications/ep/pcpr/censusofpopulation2022-preliminaryresults/housing/</u>
- 71 Central Statistics Office (2023) Preliminary reasons for vacant dwellings, Census 2022 (online) Available at: <u>https://data.cso.ie/</u>
- 72 Government of Ireland (2021) Housing for All a New Housing Plan for Ireland [pdf] Available at: <u>https://www.gov.ie/en/publication/ef5ec-housing-for-all-a-new-housing-plan-for-ireland/</u>
- 73 Longford County Council (2022) Housing for All Housing Delivery Action Plan 2022-2026 [online] Available at: <u>https://www.longfordcoco.ie/services/housing/lcc-housing-delivery-action-plan-2022-2026.docx</u>
- 74 Longford County Council (2019) Longford Traveller Accommodation Plan 2019-2024 (pdf) Available at: <u>https://www.longfordcoco.ie/services/housing/housingdocuments/traveller-accommodation-programme/final-adopted-travelleraccommodation-programme-2019-2024.pdf</u>
- 75 Longford County Council (2021) Longford County Development Plan 2021-2027: Chapter 4 [online] Available at: <u>https://www.longfordcoco.ie/services/planning/longford-county-</u> development-plan-2021-2027/volume-1-written-statement-compressed.pdf
- 76 Department of Housing, Local Government and Heritage (2021) Housing Need and Demand Assessment (HNDA) [online] Available at: <u>https://www.gov.ie/en/publication/eaa99-housing-need-and-demand-assessment-hnda/</u>
- 77 Department of Housing, Local Government and Heritage (2023) Monthly Homelessness Report – January 2023 [online] Available at: <u>https://www.gov.ie/en/publication/5f2b0-homeless-report-january-2023/</u>

- 78 Longford County Council (2021) Longford County Development Plan 2021-2027: Chapter 4 [online] Available at: <u>https://www.longfordcoco.ie/services/planning/longford-county-</u> <u>development-plan-2021-2027/volume-1-written-statement-compressed.pdf</u>
- 79 Eastern and Midland Regional Assembly (2019) Regional Spatial and Economic Strategy 2019-2031 [online] Available at: <u>https://emra.ie/dubh/wp-</u> <u>content/uploads/2020/05/EMRA\_RSES\_1.4.5web.pdf</u>
- 80 Census (2016) Census of Population 2016 Profile 9 Health, Disability and Carers: General Health [online] Available at: <u>https://www.cso.ie/en/releasesandpublications/ep/p-cp9hdc/p8hdc/p9gh/</u>
- 81 Census (2016) Census of Population 2016 Profile 9 Health, Disability and Carers: General Health [online] Available at: <u>https://www.cso.ie/en/releasesandpublications/ep/p-cp9hdc/p8hdc/p9gh/</u>
- 82 Central Statistics Office (2022) Irish Health Survey 2022 (online) Available at: <u>https://www.gov.ie/en/publication/f9e67-healthy-ireland-survey-2022/</u>
- 83 Study conducted by University College Cork: https://www.inmo.ie/Article/PrintArticle/10421
- Healthy Ireland (2016) National Physical Activity Plan for Ireland (online) Available at: https://assets.gov.ie/7563/23f51643fd1d4ad7abf529e58c8d8041.pdf
- 85 Mental Health Ireland (2016) Health at a Glance Report (online) Available at: <u>https://www.mentalhealthireland.ie/research/</u>
- 86 Mental Health Ireland (2018) Mental Health Survey (online) Available at: https://www.mentalhealthireland.ie/research/
- 87 <u>https://www.rcsi.com/impact/details/2022/09/green-spaces-and-safe-neighbourhoods-could-help-tackle-overweight-and-obesity#:~:text=A%20recent%20report%20from%20the,to%20be%20obese%20by%202025</u>.
- 88 EPA (2022) Air Quality in Ireland 2021. [online] Available at: https://indd.adobe.com/view/3ec6ff15-ca56-4ad3-ae9e-8046e32e833d

- 89 European Environment Agency (2021) Air Quality in Europe 2021 [online] Available at: <u>https://www.eea.europa.eu/publications/air-quality-in-europe-2021/table-4</u>
- 90 Longford County Council (2021) Longford County Development Plan 2021-2027 [online] Available at: <u>https://www.longfordcoco.ie/services/planning/longford-county-</u> <u>development-plan-2021-2027/volume-1-written-statement-compressed.pdf</u>
- 91 Census (2016) Census of Population 2016 Profile 9 Health, Disability and Carers: General Health [online] Available at: <u>https://www.cso.ie/en/releasesandpublications/ep/p-cp9hdc/p8hdc/p9gh/</u>
- 92 Arup (2022) Draft Active Travel Strategy Modal split based on 2016 Census. [unpublished]
- **93** Central Statistics Office (2022) Travel Behaviour Trends 2021 (online) Available at: <u>https://www.cso.ie/en/releasesandpublications/ep/p-</u> <u>ntstb/travelbehaviourtrends2021/howwetravelled/c</u>
- 94 ROD-AECOM. N4 Mullingar and Longford (Roosky) Project Website [online] Available at: <u>https://n4mullingartolongford.ie/</u>
- 95 Pobal (2016) Pobal HP Deprivation Index Deprivation by small area [online] Available at: <u>https://www.rte.ie/deprivation/</u>
- 96 Census (2016) Census of Population 2016 Profile 9 Health, Disability and Carers: General Health [online] Available at: <u>https://www.cso.ie/en/releasesandpublications/ep/p-cp9hdc/p8hdc/p9gh/</u>
- **97** Central Statistics Office (2022) Irish Health Survey 2022 (online) Available at: <a href="https://www.gov.ie/en/publication/f9e67-healthy-ireland-survey-2022/">https://www.gov.ie/en/publication/f9e67-healthy-ireland-survey-2022/</a>
- 98 IPCC (2019) IPCC Special Report Global Warming of 1.5°C (online) Available at: <u>https://www.ipcc.ch/sr15/</u>
- BBC (2019) 'Climate change: Ireland declares a climate emergency'
   [online] Available at: <u>https://www.bbc.co.uk/news/world-europe-48221080</u>
- **100** Longford County Council (2019) Climate Change Adaptation Strategy [online] Available at:

#### References

https://www.longfordcoco.ie/services/environment/climate-action/climatechange-adaptation-strategy.pdf

- 101 Longford County Council (2019) Climate Change Adaptation Strategy [online] Available at: <u>https://www.longfordcoco.ie/services/environment/climate-action/climatechange-adaptation-strategy.pdf</u>
- **102** Department of the Environment, Climate and Communications (2022) Climate Action Plan 2023 [online] Available at: <u>https://www.gov.ie/en/publication/7bd8c-climate-action-plan-2023/</u>
- 103 Longford County Council (2019) Climate Change Adaptation Strategy [online] Available at: <u>https://www.longfordcoco.ie/services/environment/climate-action/climatechange-adaptation-strategy.pdf</u>
- 104 Longford County Council (2019) Climate Change Adaptation Strategy [online] Available at: <u>https://www.longfordcoco.ie/services/environment/climate-action/climatechange-adaptation-strategy.pdf</u>
- **105** EPA. What impact will climate change have on Ireland? [online] Available at: <u>https://www.epa.ie/environment-and-you/climate-change/what-impact-will-climate-change-have-for-ireland/</u>
- **106** Dáil Éireann Debate (16<sup>th</sup> February 2022) Local Authorities [online] Available at: <u>https://www.oireachtas.ie/en/debates/question/2022-02-</u> <u>16/117/</u>
- 107 Department of the Environment, Climate and Communications (2022) Climate Action Plan 2023 [online] Available at: https://www.gov.ie/en/publication/7bd8c-climate-action-plan-2023/
- **108** However, at this stage the 2021 figures are provisional and should be interpreted with caution.
- 109 Department of the Environment, Climate and Communications (2022) Climate Action Plan 2023 [online] Available at: <u>https://www.gov.ie/en/publication/7bd8c-climate-action-plan-2023/</u>

- 110 EPA (2022) Ireland's Greenhouse Gas Emissions Projections 2021 to 2040 (pdf) Available at: <u>https://www.epa.ie/publications/monitoring--</u> <u>assessment/climate-change/air-emissions/EPA-Ireland's-GHG-</u> <u>Projections-Report-2021-2040v2.pdf</u>
- Arup (2022) Draft Active Travel Strategy Modal split based on 2016 Census. [unpublished]
- 112 Sustainable Energy Authority In Ireland (2022) Energy in Ireland 2021 Report (pdf) Available at: <u>https://www.seai.ie/publications/Energy-in-</u> <u>Ireland-2021\_Final.pdf</u>
- 113 Arup (2022) Independent Report to SIMI by Arup and Jim Power Economics: Reducing light fleet carbon emissions to achieve Irish Government targets (pdf) Available at: <u>https://www.simi.ie/assets/1/environment/reducing-light-fleet-carbonemissions-to-achieve-government-targets.pdf</u>
- 114 NWRA (2022) Regional EV Charge Point Analysis (pdf) Available at: <u>https://www.nwra.ie/wp-content/uploads/2022/11/regional-ev-charge-point-analysis-final-version-25102022.pdf</u>
- 115 Longford County Council (2019) Climate Change Adaptation Strategy [online] Available at: <u>https://www.longfordcoco.ie/services/environment/climate-action/climatechange-adaptation-strategy.pdf</u>
- 116 CAAS Itd. (2021) Strategic Flood Risk Assessment for the Longford County Development Plan 2021-2027 [online] Available at: <u>https://www.longfordcoco.ie/services/planning/longford-county-</u> <u>development-plan-2021-2027/volume-4-environmental-and-flood-reports-</u> <u>compressed.pdf</u>
- 117 EPA (2022) Air Quality in Ireland 2021. [online] Available at: https://indd.adobe.com/view/3ec6ff15-ca56-4ad3-ae9e-8046e32e833d
- **118** Government of Ireland (2020) Low Smoke Zone Maps [online] Available at: <u>https://www.gov.ie/en/collection/77db4-low-smoke-zone-maps/</u>
- 119 Air Pollution Act 1987 (Solid Fuels) Regulations 2022 (S.I. No. 529 of 2022)

- 120 EPA (2022) Air Quality [online] Available at: https://www.epa.ie/environment-and-you/air/#d.en.51765
- 121 Longford Leader (2022) Freezing conditions cause worrying spike in Longford's air pollution (online) Available at: <u>https://www.longfordleader.ie/news/home/997233/freezing-conditions-</u> <u>cause-worrying-spike-in-longford-air-pollution.html</u>
- 122 Longford County Council (2021) Longford County Development Plan 2021-2027 [online] Available at: <u>https://www.longfordcoco.ie/services/planning/longford-county-</u> development-plan-2021-2027/volume-1-written-statement-compressed.pdf
- 123 Department for Transport (2021) National Investment Framework for Transport in Ireland Background Paper 14: Alternative Demand Scenarios [online] Available at: <u>https://web.archive.org/web/20210523030620/https://assets.gov.ie/129012</u> /dbb1b875-0e56-44e7-83e8-053c3e021dde.pdf
- 124 Directive 2008/50/EC of the European Parliament The Air Quality Directive. Available at: <u>https://eur-lex.europa.eu/legal-</u> <u>content/en/ALL/?uri=CELEX:32008L0050</u>
- **125** Agriculture is the predominant land use in County Longford with approximately 7,273 hectares of farmed land.
- **126** Luvisol soils are generally fertile, widely used for agriculture and associated with significant accumulation of clay.
- **127** CORINE Land Cover classes definitions: <u>https://land.copernicus.eu/user-</u> <u>corner/technical-library/corine-land-cover-nomenclature-guidelines/html</u>
- 128 Longford County Council (2021) Longford County Development Plan 2021-2027: Chapter 6 Regeneration [online] Available at: <u>https://www.longfordcoco.ie/services/planning/longford-county-</u> <u>development-plan-2021-2027/volume-1-written-statement-compressed.pdf</u>
- 129 EPA (2022) Water Quality in Ireland 2016-2021 Summary Report [online] Available at: <u>https://www.epa.ie/publications/monitoring--</u> <u>assessment/freshwater--marine/water-quality-in-ireland-2016-2021/waterquality-2016-2021/water-quality-in-ireland-2016--2021-.php</u>

- 130 Government of Ireland (2022) Third Cycle Draft River Basin Management Plan for Ireland 2022-2027 (online) Available at: <u>https://www.gov.ie/en/consultation/2bda0-public-consultation-on-the-draft-river-basin-management-plan-for-ireland-2022-2027/</u>
- 131 Local Authority Waters Programme (online) Priority Areas for Action (online search tool) Available at: https://www.catchments.ie/data/#/areaforaction? k=6mk33c
- **132** Government of Ireland (2022) Third Cycle Draft River Basin Management Plan for Ireland 2022-2027 (online) Available at: <u>https://www.gov.ie/en/consultation/2bda0-public-consultation-on-the-draft-river-basin-management-plan-for-ireland-2022-2027/</u>
- 133 Local Authority Waters Programme (online) Priority Areas for Action (online search tool) Available at: <u>https://www.catchments.ie/data/#/areaforaction?\_k=6mk33c</u>
- 134 Longford County Council (2021) Longford County Development Plan 2021-2027: Appendix 6 [online] Available at: <u>https://www.longfordcoco.ie/services/planning/longford-county-</u> <u>development-plan-2021-2027/volume-2-appendices-compressed.pdf</u>
- 135 Longford County Council (2022) Longford Town Local Area Plan 2023-2029 Pre-Draft Issues Paper [online] Available at: <u>https://www.longfordcoco.ie/services/planning/longford-local-area-plan-</u> 2023-2029/longford-lap-issues-paper.pdf
- 136 Longford County Council (2021) Longford County Development Plan 2021-2027: Chapter 11 [online] Available at: <u>https://www.longfordcoco.ie/services/planning/longford-county-</u> <u>development-plan-2021-2027/volume-1-written-statement-compressed.pdf</u>
- 137 Longford County Council (2021) Longford County Development Plan 2021-2027: Chapter 6 Regeneration [online] Available at: <u>https://www.longfordcoco.ie/services/planning/longford-county-</u> <u>development-plan-2021-2027/volume-1-written-statement-compressed.pdf</u>
- 138 Longford County Council (2021) Longford CDP Annex 4: Landscape Character Assessment [online] Available at: <u>https://www.longfordcoco.ie/uploadedfiles/longfordcoco/our\_departments/</u>

planning/documents/draft\_county\_development\_plan/annex%204%20land scape%20character%20assessment.pdf

- 139 Longford County Council (2021) Longford County Development Plan 2021-2027: Chapter 14 [online] Available at: <u>https://www.longfordcoco.ie/services/planning/longford-county-</u> <u>development-plan-2021-2027/volume-1-written-statement-compressed.pdf</u>
- 140 Longford County Council (2021) Longford County Development Plan 2021-2027: Chapter 14 [online] Available at: <u>https://www.longfordcoco.ie/services/planning/longford-county-</u> <u>development-plan-2021-2027/volume-1-written-statement-compressed.pdf</u>
- 141 Longford County Council (2021) Longford County Development Plan 2021-2027: Appendix 9 [online] Available at: <u>https://www.longfordcoco.ie/services/planning/longford-county-</u> <u>development-plan-2021-2027/volume-1-written-statement-compressed.pdf</u>
- **142** ROD-AECOM. N4 Mullingar and Longford (Roosky) Project Website [online] Available at: <u>https://n4mullingartolongford.ie/</u>
- 143 National Transport Authority (2019) Heavy Rail Census Report 2019 (online) Available at: <u>https://www.nationaltransport.ie/publications/nta-heavy-rail-census-report-2019/</u>
- 144 Arup (2022) Draft Active Travel Strategy [unpublished].
- **145** Arup (2022) Draft Longford Local Transport Plan [unpublished].
- 146 Arup (2022) Draft Active Travel Strategy [unpublished].
- 147 Arup (2022) Draft Active Travel Strategy [unpublished].
- **148** Arup (2022) Draft Longford Local Transport Plan [unpublished].
- **149** ROD-AECOM. N4 Mullingar and Longford (Roosky) Project Website [online] Available at: <u>https://n4mullingartolongford.ie/</u>
- 150 EPA. Municipal Waste [online] Available at: <u>https://www.epa.ie/our-services/monitoring--assessment/assessment/irelands-environment/waste/current-trends-waste/#:~:text=Of%20the%20municipal%20waste%20generated,from%20
  14%25%20in%202018).</u>

- 151 Eastern-Midlands Region (2105) Waste Management Plan 2015-2021
   [online] available at: <u>http://emwr.ie/emwr-plan/</u>
- 152 Longford County Council (2021) Longford County Development Plan 2021-2027: Chapter 5 [online] Available at: <u>https://www.longfordcoco.ie/services/planning/longford-county-</u> <u>development-plan-2021-2027/volume-1-written-statement-compressed.pdf</u>
- 154 Department for Communities and Local Government (2014) National Planning Policy for Waste [online] Available at: <u>https://www.gov.uk/Government/uploads/system/uploads/attachment\_data</u> /file/364759/141015\_National\_Planning\_Policy\_for\_Waste.pdf
- clv IPCC (2022) Sixth Assessment Report on Climate Change (online) Available at: <u>https://www.ipcc.ch/report/ar6/wg2/</u>
- clvi United Nations (2015) Transforming our world: the 2030 Agenda for Sustainable Development (pdf) Available at: <u>https://www.un.org/ga/search/view\_doc.asp?symbol=A/RES/70/1&Lang=E</u>
- clvii United Nations (2015) Paris Climate Change Agreement (pdf) Available at: https://unfccc.int/sites/default/files/english\_paris\_agreement.pdf
- clviii United Nations (2010) The Cancun Agreement (online) Available at: <u>https://unfccc.int/process/conferences/pastconferences/cancun-climate-</u> <u>change-conference-november-2010/statements-and-</u> <u>resources/Agreements</u>
- clix United Nations (2002) Johannesburg Declaration of Sustainable Development (online) Available at: https://www.un.org/esa/sustdev/documents/WSSD\_POI\_PD/English/POI\_ PD.htm
- **clx** Council of Europe (2000) *Florence (European Landscape) Convention* (pdf) Available at: <u>https://rm.coe.int/1680080621</u>

- clxi WHO (1999) Air quality guidelines for Europe: second edition (pdf) Available at: https://www.euro.who.int/ data/assets/pdf file/0005/74732/E71922.pdf
- clxii United Nations (1998) *Aarhus Convention* (pdf) Available at: https://unece.org/fileadmin/DAM/env/pp/documents/cep43e.pdf
- clxiii United Nations (1997) *Kyoto Protocol* (pdf) Available at: https://unfccc.int/resource/docs/convkp/kpeng.pdf
- clxiv United Nations (1992) UN Convention on Biological Diversity (pdf) Available at: <u>https://www.cbd.int/doc/legal/cbd-en.pdf</u>
- clxv Council of Europe (1992) European Convention on the Protection of the Archaeological Heritage (Valletta) (pdf) Available at: <u>https://rm.coe.int/168007bd25</u>
- clxvi Council of Europe (1985) Grenada Convention for the Protection of the Architectural Heritage of Europe (pdf) Available at: <u>https://rm.coe.int/168007a087</u>
- clxvii United Nations (1979) Bonn Convention on the Conservation of Migratory Species of Wild Animals (pdf) Available at: https://www.cms.int/sites/default/files/instrument/CMS-text.en\_.PDF
- clxviii Council of Europe (1979) Bern Convention on European Wildlife and Natural Habitats (pdf) Available at: <u>https://rm.coe.int/1680078aff</u>
- clxix European Commission (1979) Geneva Convention on Long-range Transboundary Air Pollution (pdf) Available at: <u>https://treaties.un.org/doc/Treaties/1979/11/19791113%2004-</u> <u>16%20PM/Ch\_XXVII\_01p.pdf</u>
- **clxx** United Nations (1972) UNESCO World Heritage Convention (pdf) Available at: <u>https://whc.unesco.org/archive/convention-en.pdf</u>
- clxxi United Nations (1971) Ramsar Convention Convention on Wetlands of International Importance (pdf) Available at: <u>https://www.ramsar.org/sites/default/files/documents/library/current\_conve</u> <u>ntion\_text\_e.pdf</u>

- clxxii European Commission (2001) SEA Directive (online) Available at: https://eur-lex.europa.eu/legal-content/EN/TXT/?uri=CELEX:32001L0042
- clxxiii European Commission (2021) *European Climate Law* (online) Available at: <u>https://eur-lex.europa.eu/legal-</u> content/EN/TXT/?uri=CELEX:32021R1119
- clxxiv European Parliament (2018) *Renewable Energy Directive (recast)* (pdf) Available at: <u>https://eur-lex.europa.eu/legal-</u> <u>content/EN/TXT/PDF/?uri=CELEX:32018L2001&from=fr</u>
- clxxv European Parliament (2018) *Effort Sharing Regulation* (online) Available at: <u>https://eur-lex.europa.eu/legal-</u> content/EN/TXT/?uri=celex%3A32018R0842
- clxxvi European Parliament (2016) National Emissions reduction Commitments Directive (online) available at: <u>https://eurlex.europa.eu/legal-</u> <u>content/EN/TXT/?uri=uriserv:OJ.L\_.2016.344.01.0001.01.ENG&toc=OJ:L:</u> <u>2016:344:TOC</u>
- clxxvii European Commission (2009) *Birds Directive* (online) Available at: <u>https://eur-lex.europa.eu/legal-</u> <u>content/EN/TXT/?uri=CELEX%3A32009L0147</u>
- clxxviii European Commission (2008) *The Air Quality Directive* (pdf) Available at: <u>https://eur-</u> <u>lex.europa.eu/LexUriServ/LexUriServ.do?uri=OJ:L:2008:152:0001:0044:E</u> <u>N:PDF</u>
- clxxix European Commission (2007) *Floods Directive* (online) Available at: <u>https://eur-lex.europa.eu/legal-content/EN/TXT/?uri=celex:32007L0060</u>
- clxxx European Commission (2000) Water Framework Directive (online) Available at: <u>https://eur-lex.europa.eu/legal-</u> <u>content/EN/TXT/?uri=CELEX:32000L0060</u>
- clxxxi Council of Europe (1998) Drinking Water Directive (online) Available at: <u>https://eur-lex.europa.eu/legal-</u> <u>content/EN/TXT/?uri=celex%3A31998L0083</u>

- clxxxii European Commission (1992) *Habitats Directive* (online) Available at: <u>https://eur-lex.europa.eu/legal-</u> content/EN/TXT/?uri=celex%3A31992L0043
- clxxxiii European Commission (2020) Eighth Environmental Action Programme (pdf) Available at: https://ec.europa.eu/environment/pdf/8EAP/2020/10/8EAP-draft.pdf
- clxxxiv European Commission (2020) 2030 Climate Target Plan (online) Available at: <u>https://ec.europa.eu/clima/policies/eu-climate-action/2030\_ctp\_en</u>
- **clxxxv** European Commission (2020) *2050 long-term strategy* (online) Available at: <u>https://ec.europa.eu/clima/policies/strategies/2050\_en#tab-0-0</u>
- clxxxvi European Commission (2020) EU Biodiversity strategy for 2030 (pdf) Available at: <u>https://ec.europa.eu/info/strategy/priorities-2019-</u> 2024/european-green-deal/actions-being-taken-eu/eu-biodiversity-<u>strategy-2030\_en#the-business-case-for-biodiversity</u>
- clxxxvii European Commission (2021) Fit for 55 Package (online) Available at: <u>https://www.consilium.europa.eu/en/policies/green-deal/fit-for-55-the-eu-plan-for-a-green-transition/</u>
- clxxxviii European Commission (2019) European Green Deal (pdf) Available at: <u>https://ec.europa.eu/info/sites/default/files/european-green-deal-communication\_en.pdf</u>
- clxxxix European Commission (1999) European Spatial Development Perspective (pdf) Available at: <u>https://ec.europa.eu/regional\_policy/sources/docoffic/official/reports/pdf/su</u> <u>m\_en.pdf</u>
- cxc Irish Ministers (2004) European Communities (Environmental Assessment of Certain Plans and Programmes) Regulations 2004 (online) Available at: <u>http://www.irishstatutebook.ie/eli/2004/si/435/made/en/print</u>
- **cxci** Irish Ministers (2011) European Communities (Environmental Assessment of Certain Plans and Programmes) (Amendment) Regulations 2011

(online) Available at: http://www.irishstatutebook.ie/eli/2011/si/200/made/en/print

- cxcii Irish Ministers (2000) The Wildlife Act 1976 and Wildlife (Amendment) Act 2000 (online) Available at: http://www.irishstatutebook.ie/eli/2000/act/38/enacted/en/print
- cxciii Irish Ministers (2011) European Communities (Birds and Natural Habitats) Regulations 2011 (S.I. 477 of 2011 as amended) (online) Available at: <u>http://www.irishstatutebook.ie/eli/2011/si/477/made/en/print</u>
- cxciv Government of Ireland (2021) *Climate Action and Low Carbon* Development (Amendment) Act 2021 (pdf) Available at: https://www.irishstatutebook.ie/eli/2021/act/32/section/15/enacted/en/html
- **cxcv** Department of Rural and Community Development (2022) Town Centre First: A Policy Approach for Irish Towns (online) Available at: <u>https://www.gov.ie/en/publication/473d3-town-centre-first-policy/</u>
- cxcvi Government of Ireland (2022) National Sustainable Mobility Policy (pdf) Available at: <u>https://www.gov.ie/en/publication/848df-national-sustainable-mobility-policy/#</u>
- cxcvii Government of Ireland (2018) Project Ireland 2040 National Planning Framework (pdf) Available at: https://assets.gov.ie/100716/f6daba1e-cb06-4eeb-94a7-98fea655517e.pdf
- cxcviii Government of Ireland (2020) Programme for Government: Our Shared Future (pdf) Available at: <u>https://assets.gov.ie/130911/fe93e24e-</u> <u>dfe0-40ff-9934-def2b44b7b52.pdf</u>
- cxcix Government of Ireland (2018) National Adaptation Framework (pdf) Available at: <u>https://assets.gov.ie/76430/d35c3843-29c7-419a-b48b-ad5db2bfb118.pdf</u>
- cc Government of Ireland (2021) Housing for All a New Housing Plan for Ireland [pdf] Available at: <u>https://www.gov.ie/en/publication/ef5ec-housing-for-all-a-new-housing-plan-for-ireland/</u>
- cci Longford County Council (2022) Housing for All Housing Delivery Action Plan 2022-2026 [online] Available at:

https://www.longfordcoco.ie/services/housing/lcc-housing-delivery-actionplan-2022-2026.docx

- ccii Department of the Environment, Climate and Communications (2022) Climate Action Plan 2023 [online] Available at: https://www.gov.ie/en/publication/7bd8c-climate-action-plan-2023/
- cciii Department of Housing, Local Government and Heritage (2022) Ireland's 4th National Biodiversity Action Plan. Draft for Public Consultation (online) Available at: <u>https://www.gov.ie/en/consultation/1566c-public-consultationon-irelands-4th-national-biodiversity-action-plan/</u>
- cciv Department for Housing, Local Government and Heritage (2022) Draft River Basin Management Plan for Ireland 2022-2027 [online] Available at: <u>https://www.gov.ie/pdf/?file=https://assets.gov.ie/199144/7f9320da-ff2e-4a7d-b238-2e179e3bd98a.pdf#page=null</u>
- **ccv** Government of Ireland (2021) Housing for All a New Housing Plan for Ireland [pdf] Available at: <u>https://www.gov.ie/en/publication/ef5ec-housing-for-all-a-new-housing-plan-for-ireland/</u>
- ccvi Government of Ireland (2021) Heritage Ireland 2030 (online) Available at: https://www.gov.ie/en/publication/778b8-heritage-ireland-2030/
- ccvii Government of Ireland (2017) Cleaning Our Air: Public Consultation to inform the development of a National Clean Air Strategy (pdf) available at: https://assets.gov.ie/94852/74f00e21-439b-4aa1-9ef8-88399d8b0458.pdf
- ccviii Government of Ireland (2015) National Landscape Strategy for Ireland 2015 – 2025 (pdf) Available at: <u>https://assets.gov.ie/95852/388d4758-50c1-42bd-9adc-0bdfe1291765.pdf</u>
- ccix HSE (2013) Healthy Ireland Framework 2013-2025 [online] Available at: https://www.hse.ie/eng/services/publications/corporate/hienglish.pdf
- ccx Government of Ireland (2021) Healthy Ireland Strategic Action Plan 2021-2025 [online] Available at: <u>https://www.gov.ie/en/publication/441c8-</u> <u>healthy-ireland-strategic-action-plan-2021-2025/</u>
- ccxi Eastern and Midland Regional Assembly (2019) Regional Spatial and Economic Strategy 2019-2031 [online] Available at:

https://emra.ie/dubh/wp-

content/uploads/2020/05/EMRA\_RSES\_1.4.5web.pdf

ccxii Longford County Council (2021) Longford County Development Plan [online] Available at:

https://www.longfordcoco.ie/services/planning/longford-countydevelopment-plan-2021-

2027/#:~:text=The%20County%20Development%20Plan%20is,Regulation s%202001%20(as%20amended).

ccxiii Longford County Council (2016) Longford Local Economic and Community Plan 2016-2022 (online) Available at: <u>https://www.longfordcoco.ie/services/community-development/localcommunity-development-committee/local-economic-and-communityplan/#:~:text=The%20purpose%20of%20the%20County,business%20and %20visits%20County%20Longford.</u>

- ccxiv Longford County Council (2019) Camlin Quarter Urban Design Framework [online] Available at: <u>https://www.longfordcoco.ie/services/regeneration/camlin-quarter-master-plan/camlin-quarter-urban-design-report.pdf</u>
- ccxv Longford County Council (2019) Climate Change Adaptation Strategy [online] Available at: <u>https://www.longfordcoco.ie/services/environment/climate-action/climatechange-adaptation-strategy.pdf</u>
- ccxvi Longford County Council (2019) Longford Traveller Accommodation Plan 2019-2024 (pdf) Available at: <u>https://www.longfordcoco.ie/services/housing/housing-</u> <u>documents/traveller-accommodation-programme/final-adopted-traveller-</u> <u>accommodation-programme-2019-2024.pdf</u>

ccxvii Longford County Council (2018) Strategic Plan for Housing People with a Disability (pdf) Available at: <u>https://www.longfordcoco.ie/services/housing/housing-</u> <u>documents/strategic-plan-for-housing-people-with-a-disability/strategicplan-for-housing-people-with-a-disability-.pdf</u>

ccxviii Longford County Council (2018) Longford Noise Action Plan 2018 – 2023 [online] Available at: https://www.longfordcoco.ie/services/environment/air-noise-pollutionmonitoring-control/noise-action-plan/noise-action-plan-2018-2023.pdf

ccxix Longford County Council (2023) County Longford Tourism Strategy 2023 – 2027 [online] Available at: <u>https://www.longford.ie/en/visit/longford-</u> tourism-

<u>tourism-</u>

strategy/#:~:text=The%20County%20Tourism%20Strategy%20sets,set%2
Oout%20in%20this%20Strategy.

## **Report produced by LUC**

#### Bristol

12th Floor, Colston Tower, Colston Street, Bristol BS1 4XE 0117 929 1997 bristol@landuse.co.uk

#### Cardiff

16A, 15th Floor, Brunel House, 2 Fitzalan Rd, Cardiff CF24 0EB 0292 032 9006 cardiff@landuse.co.uk

#### Edinburgh

Atholl Exchange, 6 Canning Street, Edinburgh EH3 8EG 0131 202 1616 edinburgh@landuse.co.uk

#### Glasgow

37 Otago Street, Glasgow G12 8JJ 0141 334 9595 glasgow@landuse.co.uk

#### London

250 Waterloo Road, London SE1 8RD 020 7383 5784 Iondon@landuse.co.uk

#### Manchester

6th Floor, 55 King Street, Manchester M2 4LQ 0161 537 5960 manchester@landuse.co.uk

#### landuse.co.uk

Landscape Design / Strategic Planning & Assessment Development Planning / Urban Design & Masterplanning Environmental Impact Assessment / Landscape Planning & Assessment Landscape Management / Ecology / Historic Environment / GIS & Visualisation